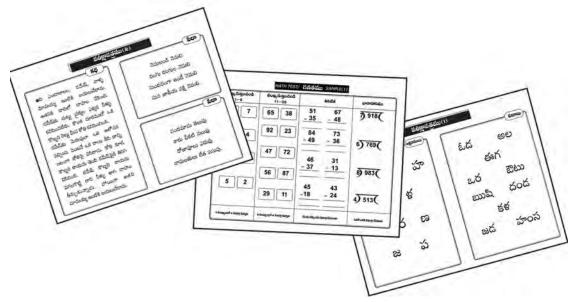


# ANDHRA PRADESH RURAL

	Anganwadi or Balwadi		PRIVATE SCHOOL	STD 1-2 : LEAR	RNING LEVELS		STD 3-5 : LEAR	NING LEVELS	
District	% Children (Age 3-4) in Anganwadi or pre-school	% Children (Age: 6-14) Out of School		% Children (Std 1-2) who CAN READ letters, words or more	% Children (Std 1-2) who CAN RECOGNIZE NUMBERS (1-9) or more	% Children (Std 3-5) who CAN READ Level 1 (Std 1 Text) or more	% Children (Std 3-5) who CAN DO SUBTRACTION or more	% Children (Std 3-5) who CAN TELL TIME of both clocks	% Children (Std 3-5) who CAN DO CURRENCY TASKS
Adilabad	80.9	8.1	27.2	77.6	82.7	47.6	39.6	29.5	54.6
Anantapur	83.7	4.6	22.4	81.1	83.9	70.0	65.5	29.2	82.0
Chittoor	84.9	1.9	24.7	94.6	94.6	77.8	68.3	41.2	79.0
Cuddapah	86.6	2.1	58.8	95.7	94.5	78.7	79.5	66.9	75.2
East Godavari	98.3	2.6	24.2	86.3	89.0	65.1	58.7	27.1	83.9
Guntur	81.7	2.6	22.1	94.3	93.8	70.0	58.3	37.8	67.4
Karimnagar*		4.0	45.9	83.4	87.7	71.4	58.4	20.6	76.7
Khammam	67.3	5.6	23.0	91.4	92.5	69.2	71.7	30.8	81.4
Krishna*		1.5	32.0	89.7	90.2	79.1	64.9	25.6	78.1
Kurnool	98.6	6.2	26.1	87.8	88.1	75.1	71.7	39.5	76.1
Mahbubnagar	83.6	3.8	26.3	79.2	81.4	64.4	52.3	39.9	73.1
Medak	78.6	2.5	24.7	75.8	81.1	69.6	50.9	29.7	81.7
Nalgonda	88.7	2.5	25.9	88.0	89.8	77.9	66.6	30.1	71.4
Nellore	93.5	4.3	22.5	96.3	95.4	78.5	73.3	35.2	90.9
Nizamabad	95.0	2.9	28.5	88.1	87.6	77.3	69.4	22.3	78.4
Prakasam	96.4	1.9	22.8	83.0	82.4	78.6	76.1	41.7	83.4
Rangareddy	78.8	1.8	30.8	81.6	84.5	61.6	47.6	23.5	75.2
Srikakulam	89.1	3.1	14.4	90.1	87.3	81.9	75.9	31.8	88.2
Visakhatnam	98.3	3.1	15.5	78.8	76.8	65.5	52.8	13.5	71.9
Vizianagaram	88.7	3.1	17.6	87.5	85.7	69.3	61.7	24.8	75.6
Warangal*		3.0	44.8	91.8	90.6	70.4	58.8	47.6	68.3
West Godavari	81.8	5.0	27.6	91.7	93.7	82.4	71.1	25.9	85.9
Total	87.9	3.4	27.6	87.0	87.9	72.1	63.4	32.7	77.3

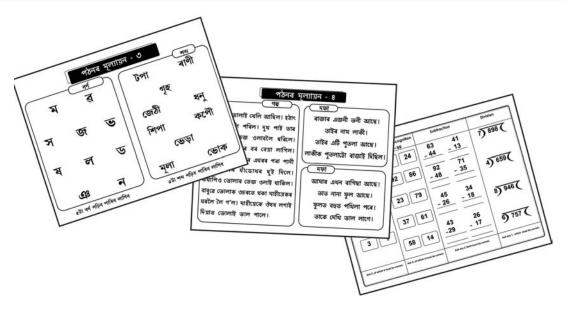


<sup>\*</sup> Blank cells indicate insufficient data.





	Anganwadi or Balwadi	OUT OF SCHOOL	PRIVATE SCHOOL	STD 1-2 : LEAF	RNING LEVELS				
District	% Children (Age 3-4) in Anganwadi or pre-school		% Children (Age: 6-14) in Private school	% Children (Std 1-2) who CAN READ letters, words or more	% Children (Std 1-2) who CAN RECOGNIZE NUMBERS (1-9) or more	% Children (Std 3-5) who CAN READ Level 1 (Std 1 Text) or more	% Children (Std 3-5) who CAN DO SUBTRACTION or more	% Children (Std 3-5) who CAN TELL TIME of both clocks	% Children (Std 3-5) who CAN DO CURRENCY TASKS
Barpeta	89.5	4.9	15.9	71.4	72.9	63.9	41.0	51.0	81.8
Bongaigaon	55.6	4.2	15.7	75.4	77.1	61.0	43.5	47.5	65.8
Cachar	60.8	4.1	7.3	79.9	82.5	40.5	31.6	20.6	71.9
Darrang	59.5	12.8	20.8	72.1	79.7	73.2	63.1	54.3	70.5
Dhemaji	50.0	3.1	11.3	63.4	69.9	42.8	21.7	34.5	71.2
Dhubri	84.8	9.1	5.4	65.8	70.4	52.8	49.0	43.1	65.8
Dibrugarh	80.0	4.3	25.0	80.6	85.7	67.7	58.8	56.7	79.4
Goalpara	84.2	4.4	11.9	73.1	76.2	65.0	50.0	58.1	81.1
Golaghat	66.7	4.5	20.6	76.5	78.6	63.3	45.2	38.8	63.3
Hailakandi	60.1	4.2	7.0	81.6	68.3	64.4	51.4	57.0	71.0
Jorhat	80.5	3.5	15.2	90.4	87.5	66.7	50.4	44.4	66.4
Kamrup	86.4	4.7	18.1	78.4	81.3	61.4	52.1	50.4	65.4
Karbi Anglang	22.4	4.1	7.4	98.3	97.7	56.6	54.1	68.1	78.7
Karimganj	74.1	4.6	8.6	85.4	82.9	55.4	34.2	45.6	69.0
Kokrajhar	62.5	4.7	19.7	65.0	68.7	55.2	31.8	21.1	57.2
Lakhimpur	81.2	4.9	11.5	69.0	69.0	56.9	50.3	55.4	68.4
Marigaon	94.9	6.1	9.4	59.7	66.9	61.2	49.2	38.1	78.4
Nagaon	85.3	2.4	5.3	78.7	80.8	59.2	40.8	36.4	79.7
Nalbari	89.4	4.1	19.2	84.6	82.9	76.7	65.8	55.8	92.9
North Cachar Hill	65.6	2.4	19.7	93.2	91.5	72.8	74.9	73.1	75.1
Sivasagar	68.3	4.6	11.6	79.3	85.6	74.4	56.9	37.0	78.2
Sonitpur	81.3	11.3	15.7	74.4	75.2	51.0	29.0	33.3	73.0
Tinsukia	52.2	14.5	26.4	71.8	77.1	58.5	42.5	43.3	73.9
Total	75.0	5.9	13.4	76.3	78.6	59.4	45.3	44.0	73.4







	Anganwadi	Оит оғ	PRIVATE							
	OR BALWADI		SCHOOL	STD 1-2 : LEAF	RNING LEVELS		STD 3-5 : LEAR	NING LEVELS		
District	% Children (Age 3-4) in Anganwadi or pre-school		% Children (Age: 6-14) in Private school	% Children (Std 1-2) who CAN READ letters, words or more	% Children (Std 1-2) who CAN RECOGNIZE NUMBERS (1-9) or more	% Children (Std 3-5) who CAN READ Level 1 (Std 1 Text) or more	% Children (Std 3-5) who CAN DO SUBTRACTION or more	% Children (Std 3-5) who CAN TELL TIME of both clocks	% Children (Std 3-5) who CAN DO CURRENCY TASKS	
Araria	10.3	12.3	2.8	48.9	57.4	58.8	49.3	39.7	77.7	
Aurangabad	80.3	1.9	9.0	76.6	79.4	70.2	53.7	49.3	70.9	
Banka	52.9	7.4	6.3	71.4	73.7	69.8	67.4	53.7	68.5	
Begusarai	50.3	5.8	7.3	69.9	71.1	72.8	69.3	59.1	80.2	
Bhagalpur	73.9	5.6	5.6	68.2	66.3	58.9	59.2	53.5	77.8	
Bhojpur	75.6	4.3	14.2	89.2	89.9	85.2	85.5	70.5	86.4	
Buxar	99.1	0.3	6.5	97.0	96.8	87.5	86.4	78.7	78.7	
Darbhanga	39.2	4.0	7.6	63.4	67.4	68.5	68.4	53.4	74.8	
Gaya	76.4	4.9	17.2	78.2	78.8	77.8	74.9	41.1	62.1	
Gopalganj*		1.2	18.8	70.9	69.8	79.2	78.6	64.3	76.3	
Jamui	66.3	3.6	3.6	72.1	66.6	73.1	70.1	61.0	72.8	
Jehanabad	73.5	4.9	7.8	71.7	81.0	77.6	67.4	55.6	77.2	
Bhabua	84.8	1.8	2.6	76.5	77.8	60.0	50.8	51.8	77.0	
Katihar	79.8	2.5	1.8	87.2	83.4	55.5	51.0	39.9	70.9	
Khagaria	84.5	3.4	7.6	76.2	73.8	67.3	61.5	47.0	72.7	
Kishanganj	42.0	3.8	12.1	64.4	61.4	65.0	50.5	69.0	68.1	
Lakhisarai	40.9	8.4	4.0	65.8	68.6	74.3	61.7	58.9	67.1	
Madhubani	55.2	7.3	3.0	64.4	64.8	62.8	52.6	49.6	74.3	
Munger	50.0	3.5	13.9	72.8	75.0	75.4	70.1	66.3	78.4	
Muzaffarpur	74.4	6.5	4.4	55.1	61.0	57.7	46.7	33.3	72.9	
Nalanda	88.1	5.6	12.2	59.3	57.9	58.0	55.6	51.4	63.8	
Nawada	67.6	4.8	9.2	77.8	71.0	66.7	57.5	63.7	84.5	
Pashchim Champaran	59.5	8.1	10.8	68.4	72.8	65.9	58.5	46.3	77.3	
Patna	53.9	2.4	17.0	81.5	82.4	65.5	62.3	69.3	84.6	
Purbi Champaran	39.2	7.4	4.2	51.8	60.1	61.8	56.3	38.5	81.2	
Purnia	62.3	10.0	2.5	80.1	74.8	70.9	67.6	63.8	72.1	
Rohtas	83.7	2.3	9.7	79.2	77.5	73.5	67.5	59.9	81.5	
Saharsa	64.4	6.5	6.6	75.2	75.7	68.3	64.4	53.3	80.3	
Samastipur	70.8	5.0	9.0	45.3	51.3	54.2	53.4	33.8	70.2	
Saran	65.0	4.8	12.2	67.7	68.6	72.6	66.1	52.7	72.2	
Sheikhpura	63.1	6.5	6.3	66.4	71.2	73.7	73.6	61.1	78.8	
Sheohar	70.7	3.0	4.1	79.6	79.7	77.6	73.8	64.9	86.5	
Sitamarhi	46.6	11.7	4.8	57.1	62.4	71.3	61.8	58.5	77.9	
Siwan	62.3	6.1	15.0	68.3	70.6	65.1	58.4	56.4	73.3	
Vaishali	35.4	4.5	16.1	89.9	89.1	73.9	64.2	51.7	83.7	
Total	60.8	5.7	8.3	68.2	70.0	67.7	62.2	52.3	75.4	

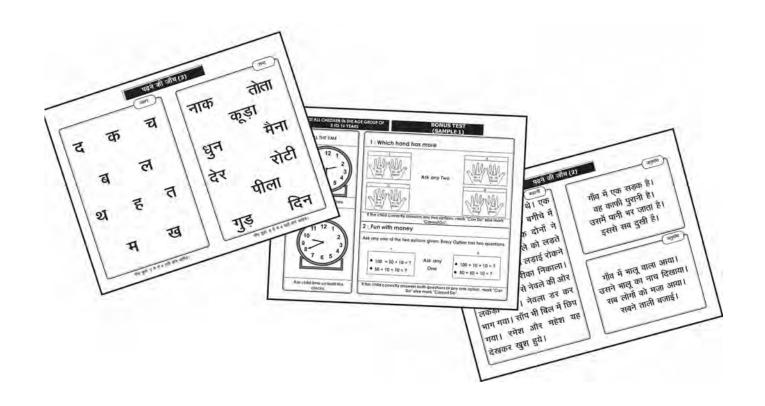
<sup>\*</sup>In 2008, ASER was not conducted in Supaul and Madhepura due to the floods.

<sup>\*</sup> Blank cells indicate insufficient data.



### CHHATTISGARH RURAL

	Anganwadi or Balwadi	OUT OF SCHOOL	PRIVATE SCHOOL	STD 1-2 : LEAR	RNING LEVELS	STD 3-5 : LEARNING LEVELS			
District		% Children (Age: 6-14) Out of School	% Children (Age: 6-14) in Private school	% Children (Std 1-2) who CAN READ letters, words or more	% Children (Std 1-2) who CAN RECOGNIZE NUMBERS (1-9) or more	% Children (Std 3-5) who CAN READ Level 1 (Std 1 Text) or more	% Children (Std 3-5) who CAN DO SUBTRACTION or more	% Children (Std 3-5) who CAN TELL TIME of both clocks	% Children (Std 3-5) who CAN DO CURRENCY TASKS
Bastar	90.7	6.0	6.0	97.1	95.8	93.5	78.9	42.1	82.3
Bilaspur	67.3	4.0	9.3	94.1	94.1	83.8	84.1	90.3	85.6
Dhamtari	87.5	2.9	10.0	96.8	96.8	91.0	88.5	59.0	79.2
Durg	75.9	4.7	8.6	99.1	97.4	90.7	86.6	64.7	83.7
Janjgir Champa	67.5	3.9	24.9	94.7	94.3	83.5	77.2	55.8	73.9
Jashpur	80.2	3.3	16.0	94.7	97.4	84.7	75.8	33.0	73.3
Kanker	95.1	1.2	6.8	88.2	91.6	82.5	85.5	70.0	75.1
Kawardha	97.9	3.5	11.3	96.5	97.3	82.9	76.8	67.8	77.7
Korba	78.4	5.2	3.0	93.9	95.1	92.0	92.3	43.1	84.6
Koriya	89.5	2.8	4.6	97.1	97.4	91.4	90.6	81.9	88.2
Mahasamund	91.3	3.1	5.9	92.6	93.6	77.7	70.1	46.6	61.4
Raigarh	77.7	3.2	11.2	88.1	86.4	79.1	69.2	54.0	72.7
Raipur	84.5	6.6	11.1	91.3	93.6	82.4	70.7	66.8	88.0
Rajnandgaon	94.7	3.0	6.9	92.1	92.6	89.5	86.7	54.7	80.7
Surguja	85.1	7.3	10.8	92.2	94.0	81.1	81.4	59.4	79.4
Total	82.8	4.6	10.3	93.8	94.4	85.1	79.9	60.9	80.3





### DADRA AND NAGAR HAVELI RURAL

### **ARITHMETIC LEVEL**

### ARITHMETIC

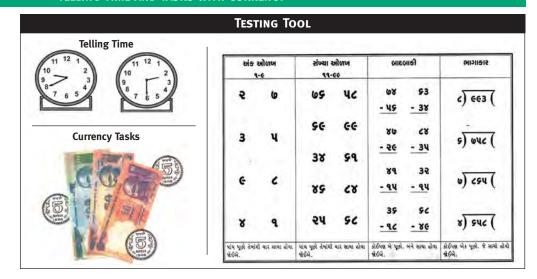
TABLE 5	TABLE 5: CLASS-WISE % CHILDREN WHO CAN										
Std.	Nothing	Recognize	Numbers	Subtract	Divide	Total					
Sta.	Nothing	1-9	10-99	Subtract	Divide	IUlal					
- 1	11.9	64.4	22.9	0.9	0.0	100					
Ш	0.0	14.7	60.6	23.9	0.9	100					
III	0.0	5.8	44.2	46.2	3.9	100					
IV	1.0	5.1	7.1	56.6	30.3	100					
٧	0.0	0.8	9.2	28.3	61.7	100					
VI	0.0	0.0	6.0	18.0	76.0	100					
VII	1.2	0.0	0.0	4.9	93.8	100					
VIII	0.0	1.4	0.0	5.6	93.1	100					
TOTAL	2.0	13.1	20.3	23.8	40.9	100					

Each cell shows the highest level of arithmetic achieved by a child. Thus a child who can do division can do subtraction, can recognize numbers 10 to 99 and 1 to 9.



### **TELLING TIME AND TASKS WITH CURRENCY**

	TABLE 6: % CHILDREN IN DIFFERENT CLASSES WHO CAN									
Std.	Tell time	Do currency tasks								
ı	4.3	5.2								
II	38.2	37.3								
III	57.3	66.0								
IV	89.9	86.9								
V	94.2	97.5								
VI	96.0	96.0								
VII	100.0	97.5								
VIII	100.0	100.0								
TOTAL	69.6	70.5								



	Anganwadi or Balwadi		PRIVATE SCHOOL	STD 1-2 : LEAI	RNING LEVELS		STD 3-5 : LEAR	NING LEVELS	
District	% Children (Age 3-4) in Anganwadi or pre-school		% Children (Age: 6-14) in Private school		% Children (Std 1-2) who CAN RECOGNIZE NUMBERS (1-9) or more	% Children (Std 3-5) who CAN READ Level 1 (Std 1 Text) or more	% Children (Std 3-5) who CAN DO SUBTRACTION or more	% Children (Std 3-5) who CAN TELL TIME of both clocks	% Children (Std 3-5) who CAN DO CURRENCY TASKS
Dadra & Nagar	87.1	2.2	10.1	94.7	93.8	83.6	75.8	80.6	83.5
Total	87.1	2.2	10.1	94.7	93.8	83.6	75.8	80.6	83.5



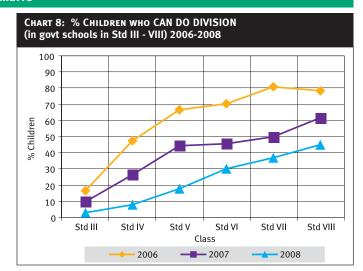
### DAMAN AND DIU RURAL

### **ARITHMETIC LEVEL**

### **ARITHMETIC**

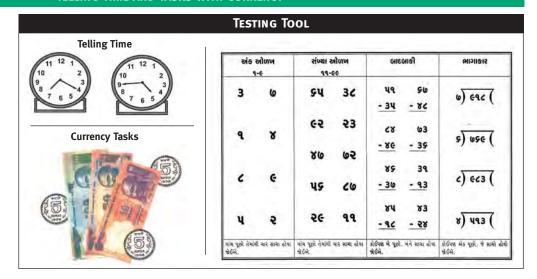
TABLE 5	TABLE 5: CLASS-WISE % CHILDREN WHO CAN										
Std.	Nothing	Recognize	Numbers	Subtract	Divide	Total					
Stu.	Nothing	1-9	10-99	Subtract	Divide	IUlat					
- 1	17.2	50.2	25.1	3.1	4.4	100					
П	8.1	35.4	40.2	14.3	2.1	100					
III	3.9	28.8	43.4	17.4	6.6	100					
IV	1.7	9.5	36.9	37.9	14.0	100					
V	1.7	10.4	19.3	46.9	21.8	100					
VI	0.2	5.1	21.0	37.4	36.4	100					
VII	2.3	2.0	11.7	44.8	39.2	100					
VIII	0.2	0.5	8.4	38.2	52.7	100					
TOTAL	4.1	16.3	24.5	31.2	24.0	100					

NOTE: Each cell shows the highest level of reading achieved by a child. Thus a child who can read Std II level text can read letters, words, and Std 1 level text.



### **TELLING TIME AND TASKS WITH CURRENCY**

	TABLE 6: % CHILDREN IN DIFFERENT CLASSES WHO CAN									
Std.	Tell time	Do currency tasks								
I	14.9	34.1								
II	17.1	44.5								
III	29.0	57.3								
IV	55.0	76.8								
٧	60.0	86.5								
VI	75.0	90.3								
VII	87.8	97.0								
VIII	97.7	97.5								
TOTAL	57.5	75.0								

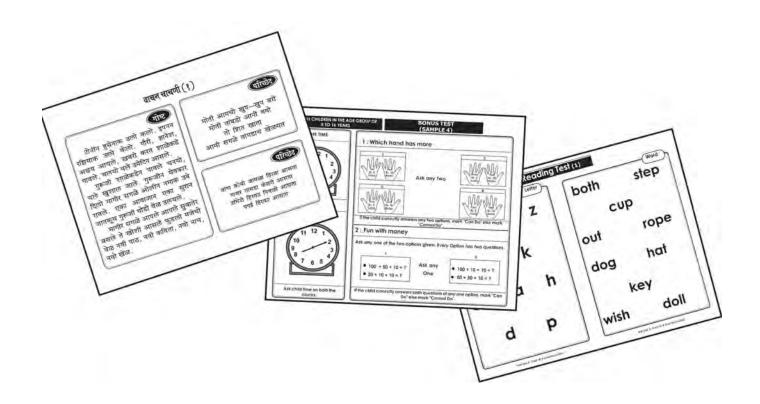


	Anganwadi or Balwadi		PRIVATE SCHOOL	STD 1-2 : LEAF	RNING LEVELS	STD 3-5 : LEARNING LEVELS			
District	% Children (Age 3-4) in Anganwadi or pre-school		% Children (Age: 6-14) in Private school	% Children (Std 1-2) who CAN READ letters, words or more	% Children (Std 1-2) who CAN RECOGNIZE NUMBERS (1-9) or more	% Children (Std 3-5) who CAN READ Level 1 (Std 1 Text) or more	% Children (Std 3-5) who CAN DO SUBTRACTION or more	% Children (Std 3-5) who CAN TELL TIME of both clocks	% Children (Std 3-5) who CAN DO CURRENCY TASKS
Diu	97.8	1.1	5.7	81.7	76.6	49.2	38.0	58.8	70.3
Daman	85.9	0.7	32.2	93.7	89.8	67.4	51.9	46.7	75.7
Total	87.9	0.7	27.5	91.5	87.4	64.3	49.6	48.8	74.8






	Anganwadi or Balwadi		PRIVATE SCHOOL	STD 1-	2 : LEARNING L	EVELS	Std 3-5 : Learning levels			
District	% Children (Age 3-4) in Anganwadi or pre-school		% Children (Age: 6-14) in Private school	% Children (Std 1-2) who CAN READ letters, words or more	% Children (Std 1-2) who CAN RECOGNIZE NUMBERS (1-9) or more	% Children (Std 3-5) who CAN READ Level 1 (Std 1 Text) or more	% Children (Std 3-5) who CAN DO SUBTRACTION or more	% Children (Std 3-5) who CAN TELL TIME of both clocks	% Children (Std 3-5) who CAN DO CURRENCY TASKS	
NorthGoa	94.2	0.2	48.0	97.3	95.5	83.8	78.4	76.5	81.9	
SouthGoa	91.6	0.2	54.0	100.0	99.3	84.1	84.1	76.2	86.8	
Total	93.3	0.2	50.3	98.6	97.3	83.9	80.6	76.4	83.7	







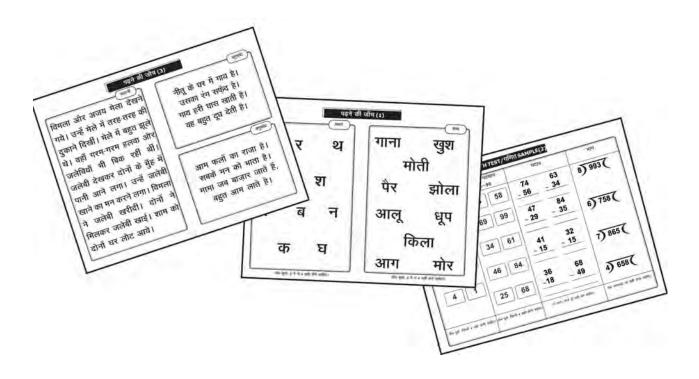
	Anganwadi or Balwadi		PRIVATE SCHOOL	STD 1-2 : LEAI	RNING LEVELS		Std 3-5 : Lear	NING LEVELS	
District	% Children (Age 3-4) in Anganwadi or pre-school		% Children (Age: 6-14) in Private school	% Children (Std 1-2) who CAN READ letters, words or more	% Children (Std 1-2) who CAN RECOGNIZE NUMBERS (1-9) or more	% Children (Std 3-5) who CAN READ Level 1 (Std 1 Text) or more	% Children (Std 3-5) who CAN DO SUBTRACTION or more	% Children (Std 3-5) who CAN TELL TIME of both clocks	% Children (Std 3-5) who CAN DO CURRENCY TASKS
Ahmadabad	87.1	4.1	5.1	58.3	65.8	51.5	40.1	27.7	44.3
Amreli	80.7	3.5	11.6	72.3	70.6	57.8	42.6	35.4	51.1
Banas Kantha	96.5	7.5	5.5	67.1	72.3	54.5	27.2	28.7	55.2
Bharuch	87.6	3.0	6.2	86.6	84.8	53.6	44.9	35.9	58.0
Bhavnagar	76.0	2.1	3.2	66.8	64.8	52.0	27.6	46.9	55.4
Dahod	77.0	5.9	8.3	70.6	65.8	62.1	44.8	55.2	64.3
Gandhinagar	79.3	2.1	19.8	92.2	89.4	77.1	62.8	40.8	55.3
Jamnagar	87.4	3.2	16.7	88.3	86.8	67.0	41.5	48.2	67.9
Junagadh	91.6	1.4	13.8	69.0	67.3	56.2	34.1	41.7	67.7
Kachchh	78.4	5.2	5.3	63.5	65.2	48.9	35.2	39.7	56.0
Kheda	83.5	2.5	14.9	74.7	80.0	59.7	33.1	13.9	65.5
Mahesana	78.2	0.8	8.7	85.4	82.6	82.9	77.5	67.8	78.4
Narmada	98.5	3.4	3.6	50.7	54.1	35.6	16.5	31.5	59.2
Navsari	94.0	3.7	5.1	96.7	98.9	67.1	66.2	49.1	75.6
Panch Mahal	98.4	3.1	4.7	82.1	81.1	54.0	34.5	39.8	51.8
Patan	95.4	2.4	1.2	97.6	89.1	85.2	69.9	58.0	62.5
Porbandar	95.2	3.6	12.8	82.7	83.7	56.5	32.2	28.8	50.6
Rajkot	78.7	4.8	9.7	67.6	67.9	55.1	31.8	45.0	58.4
Sabar Kantha	77.3	2.8	0.2	49.1	53.5	50.5	57.3	47.8	78.2
Surat	91.1	1.2	5.8	80.2	73.0	79.8	53.0	51.6	70.1
Surendranagar	82.0	6.5	4.4	82.9	77.0	66.8	52.0	40.0	67.1
Тарі	82.5	5.0	4.5	59.3	66.8	69.7	54.1	64.2	68.1
TheDangs	95.6	7.3	2.5	75.2	78.7	42.6	22.9	19.3	46.8
Vadodara	56.6	12.4	11.3	58.7	57.0	43.6	30.0	14.7	37.6
Valsad	75.5	5.1	4.3	87.4	89.6	52.1	25.1	7.3	48.4
Total	83.6	4.2	8.2	72.3	72.3	59.6	43.1	40.6	61.2





### HARYANA RURAL

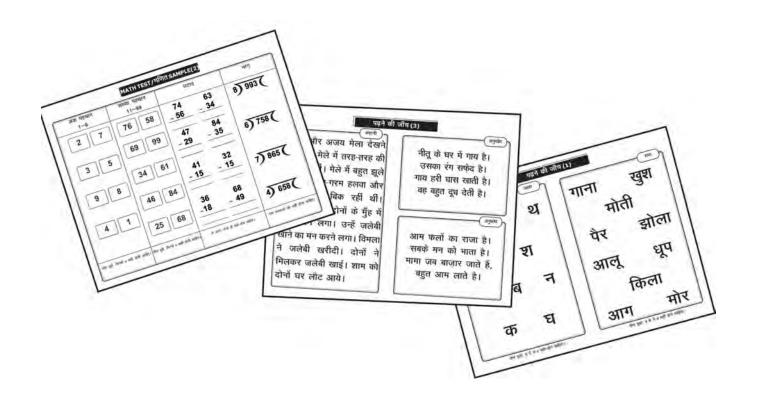
	Anganwadi or Balwadi		PRIVATE SCHOOL	STD 1-2 : LEAI	RNING LEVELS		STD 3-5 : LEAR	NING LEVELS	
District	% Children (Age 3-4) in Anganwadi or pre-school		% Children (Age: 6-14) in Private school	% Children (Std 1-2) who CAN READ letters, words or more	% Children (Std 1-2) who CAN RECOGNIZE NUMBERS (1-9) or more	% Children (Std 3-5) who CAN READ Level 1 (Std 1 Text) or more	% Children (Std 3-5) who CAN DO SUBTRACTION or more	% Children (Std 3-5) who CAN TELL TIME of both clocks	% Children (Std 3-5) who CAN DO CURRENCY TASKS
Ambala	85.2	1.4	29.9	81.2	89.0	67.8	57.7	46.2	75.3
Bhiwani	94.1	0.3	47.3	90.0	85.7	88.2	81.7	64.3	63.1
Faridabad	73.2	4.0	50.7	74.7	73.6	74.2	63.3	56.6	74.4
Fatehabad	63.4	5.9	35.0	72.9	81.2	75.8	69.1	46.8	78.1
Gurgaon	92.3	2.5	43.4	71.1	74.9	78.9	71.8	58.3	70.5
Hisar	87.5	1.7	53.2	77.3	79.6	80.1	76.4	43.8	79.4
Jhajjar	95.7	1.1	62.3	86.7	85.2	87.9	84.0	62.9	86.7
Jind	84.2	1.5	42.7	81.9	80.7	72.0	69.0	61.0	66.8
Kaithal	93.8	1.8	38.6	75.5	77.7	77.3	72.2	51.7	73.2
Karnal	95.5	1.8	26.4	78.4	77.1	73.6	69.6	46.2	63.1
Kurukshetra	72.9	1.5	37.4	68.9	70.1	54.2	46.8	44.4	61.8
Mahendragarh	89.0	1.0	48.6	80.9	82.2	77.7	66.4	43.1	73.7
Mewat	60.6	16.1	18.2	62.3	66.7	62.9	48.4	47.3	75.2
Panchkula	88.2	2.0	24.3	84.1	84.7	76.6	73.5	59.0	86.9
Panipat	97.8	1.2	31.8	80.5	82.4	71.9	63.5	46.3	75.9
Rewari	92.2	0.7	44.1	76.3	78.1	70.8	61.5	35.7	80.7
Rohtak	94.9	0.8	54.5	91.8	94.1	83.4	79.6	42.0	67.5
Sirsa	72.5	2.7	30.4	66.1	62.2	59.5	49.3	39.6	57.6
Sonipat	98.6	1.1	45.1	83.1	81.5	67.8	62.5	49.7	62.1
Yamunanagar	91.5	2.0	39.1	79.1	81.6	66.9	48.3	29.5	60.5
Total	84.5	2.9	40.3	77.2	78.5	73.3	65.7	49.0	70.7





# HIMACHAL PRADESH RURAL

	Anganwadi or Balwadi		PRIVATE SCHOOL	STD 1-	2 : LEARNING L	EVELS	STD 3-5 : LEARNING LEVELS		
District		% Children (Age: 6-14) Out of School	% Children (Age: 6-14) in Private school	% Children (Std 1-2) who CAN READ letters, words or more	% Children (Std 1-2) who CAN RECOGNIZE NUMBERS (1-9) or more	% Children (Std 3-5) who CAN READ Level 1 (Std 1 Text) or more	% Children (Std 3-5) who CAN DO SUBTRACTION or more	% Children (Std 3-5) who CAN TELL TIME of both clocks	% Children (Std 3-5) who CAN DO CURRENCY TASKS
Bilaspur	93.1	0.0	24.8	96.3	97.6	87.4	86.7	59.3	76.8
Chamba	85.0	2.3	7.8	79.7	84.8	73.2	62.7	49.1	69.1
Hamirpur	93.5	0.2	35.1	92.8	91.0	83.3	83.8	55.0	69.4
Kangra	91.9	0.4	37.6	88.8	91.6	87.6	78.0	55.6	82.3
Kinnaur	90.5	0.4	20.0	94.5	94.0	92.6	87.0	71.8	93.0
Kullu	95.1	0.1	18.8	95.4	97.7	81.9	77.4	60.3	92.3
Lahaul and Spiti	93.2	0.5	19.7	92.3	93.9	89.0	90.8	69.3	73.0
Mandi	92.3	0.8	20.3	91.2	94.6	86.2	83.9	61.0	83.2
Shimla	85.7	0.4	19.1	98.1	97.2	91.1	86.6	62.7	79.0
Sirmaur	92.1	0.7	21.8	87.5	87.0	75.5	62.4	41.4	71.7
Solan	96.8	0.8	16.2	77.0	82.1	76.6	61.3	44.1	74.2
Una	95.9	0.6	21.7	88.3	89.3	86.3	82.8	57.6	78.0
Total	91.9	0.6	24.3	89.7	91.6	84.3	77.6	55.7	79.1





# JAMMU AND KASHMIR RURAL

	Anganwadi or Balwadi		PRIVATE SCHOOL	STD 1-	2 : LEARNING L	EVELS	STD 3-	5 : LEARNING I	.EVELS
District	% Children (Age 3-4) in Anganwadi or pre-school		% Children (Age: 6-14) in Private school	% Children (Std 1-2) who CAN READ letters, words or more	% Children (Std 1-2) who CAN RECOGNIZE NUMBERS (1-9) or more	% Children (Std 3-5) who CAN READ Level 1 (Std 1 Text) or more	% Children (Std 3-5) who CAN DO SUBTRACTION or more	% Children (Std 3-5) who CAN TELL TIME of both clocks	% Children (Std 3-5) who CAN DO CURRENCY TASKS
Anantnag	44.6	2.6	39.7	91.2	85.8	50.9	54.6	42.6	76.7
Budgam	58.8	4.9	28.4	85.7	94.5	48.9	48.5	43.7	70.2
Baramulla	61.9	1.6	38.8	94.0	91.4	56.2	48.9	49.3	56.5
Doda	77.9	7.4	29.8	98.8	98.6	70.9	83.6	72.7	88.4
Jammu	80.4	0.8	57.4	79.3	81.9	53.9	50.5	51.5	75.1
Kargil	50.0	0.2	38.6	99.3	97.9	71.4	53.4	39.7	84.8
Kathua	78.8	1.4	41.9	86.0	88.9	64.2	67.9	63.7	76.1
Kupwara	69.1	3.0	31.5	87.0	89.0	44.5	48.5	42.1	66.2
Leh(Ladakh)	95.7	0.2	32.0	95.9	96.4	68.8	70.5	38.5	69.0
Pulwama	69.2	2.2	54.1	94.0	98.0	67.6	57.2	63.2	91.2
Poonch*		0.1	36.7	98.4	96.2	66.7	58.9	58.0	73.5
Rajauri	34.1	3.8	35.9	84.4	86.1	42.7	39.4	33.2	70.0
Srinagar	17.8	2.7	41.5	90.9	95.9	51.0	45.8	46.4	80.3
Udhampur	38.1	3.2	10.4	78.0	86.0	38.5	35.9	44.8	74.5
Total	61.5	2.7	37.5	89.0	90.2	55.0	54.2	50.9	74.0




<sup>\*</sup> Blank cells indicate insufficient data.



# JHARKHAND RURAL

	Anganwadi or Balwadi	OUT OF SCHOOL	PRIVATE SCHOOL	STD 1-2 : LEAF	RNING LEVELS		STD 3-5 : LEAR	NING LEVELS	
District	% Children (Age 3-4) in Anganwadi or pre-school		% Children (Age: 6-14) in Private school	% Children (Std 1-2) who CAN READ letters, words or more	% Children (Std 1-2) who CAN RECOGNIZE NUMBERS (1-9) or more	% Children (Std 3-5) who CAN READ Level 1 (Std 1 Text) or more	% Children (Std 3-5) who CAN DO SUBTRACTION or more	% Children (Std 3-5) who CAN TELL TIME of both clocks	% Children (Std 3-5) who CAN DO CURRENCY TASKS
Chatra	57.5	5.0	10.6	56.6	54.5	57.8	54.7	39.8	73.2
Dhanbad	79.2	4.8	14.8	83.3	79.6	78.0	69.9	41.5	82.7
Dumka	89.1	9.7	2.9	69.5	67.0	59.4	41.5	41.5	60.2
Garhwa	59.5	2.6	3.9	68.7	65.7	75.2	56.4	45.3	56.4
Giridih	43.7	5.0	14.0	70.9	76.7	64.0	52.3	47.6	81.2
Godda	85.0	6.2	13.0	72.3	68.6	70.3	69.5	62.8	86.7
Gumla	71.0	3.7	11.2	51.3	50.8	56.2	44.3	49.0	67.4
Hazaribagh	92.7	1.8	17.1	80.2	79.4	65.4	54.8	41.5	68.9
Jamtara	81.9	4.1	3.2	72.9	74.5	50.9	41.3	40.6	76.9
Kodarma*		0.4	5.3	71.9	69.2	87.2	67.3	77.6	86.6
Lohardaga	90.3	5.3	14.9	76.9	77.9	65.4	55.8	62.2	81.3
Pakaur	78.6	7.9	8.0	65.1	67.6	54.5	39.5	31.3	73.0
Palamu	50.7	4.5	2.3	52.1	49.5	59.7	49.5	38.2	69.0
Purbi Singhbhum	78.1	4.6	3.3	74.4	78.7	63.1	55.6	63.6	61.9
Ranchi	85.5	2.2	15.9	70.2	74.0	63.8	41.5	41.9	87.1
Sahibganj	80.2	13.9	9.7	69.5	61.2	61.3	58.2	57.6	70.4
Simdega	83.2	4.6	33.2	71.5	69.9	71.1	48.5	44.1	79.5
Total	69.4	5.9	9.9	68.8	68.1	61.9	49.9	44.0	69.5

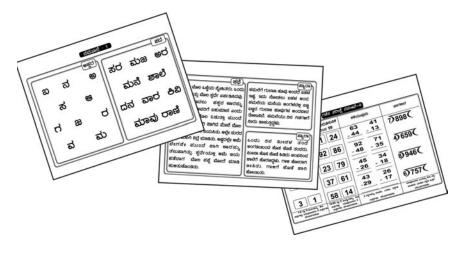


<sup>\*</sup> Blank cells indicate insufficient data.



# KARNATAKA RURAL

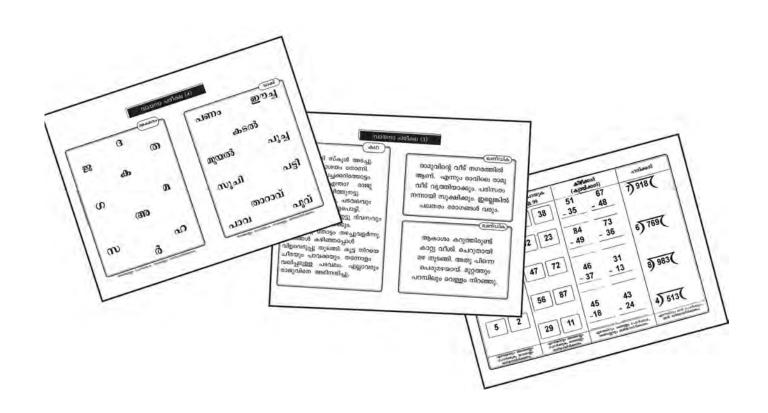
	Anganwadi or Balwadi	OUT OF SCHOOL	PRIVATE SCHOOL	STD 1-2 : LEAF	RNING LEVELS		STD 3-5 : LEAR	NING LEVELS	
District	% Children (Age 3-4) in Anganwadi or pre-school		% Children (Age: 6-14) in Private school	% Children (Std 1-2) who CAN READ letters, words or more	% Children (Std 1-2) who CAN RECOGNIZE NUMBERS (1-9) or more	% Children (Std 3-5) who CAN READ Level 1 (Std 1 Text) or more	% Children (Std 3-5) who CAN DO SUBTRACTION or more	% Children (Std 3-5) who CAN TELL TIME of both clocks	% Children (Std 3-5) who CAN DO CURRENCY TASKS
Bagalkot	83.5	5.2	11.3	83.7	82.7	49.8	36.3	44.6	70.3
Bangalore	89.5	1.1	47.1	88.8	90.1	67.5	57.7	46.7	82.8
Bangalore Rural	96.1	0.2	20.1	97.2	95.1	72.2	56.1	55.2	89.6
Belgaum	90.0	2.1	17.9	76.9	81.0	56.8	31.1	28.6	67.5
Bellary	89.1	14.1	13.1	89.1	88.6	54.2	25.8	28.8	82.5
Bidar	97.4	3.7	24.9	65.6	72.1	44.0	28.5	31.2	74.4
Bijapur	91.3	4.5	15.4	75.7	72.0	54.7	39.9	52.2	86.3
Chamaraj Nagar	95.2	2.1	14.3	81.6	76.8	55.9	33.8	32.7	67.8
Chikmagalur	91.8	0.4	20.9	93.8	90.7	71.9	46.1	51.9	82.4
Chitradurga	94.5	1.3	13.9	90.7	89.5	69.8	58.9	61.3	77.0
Dakshin Kannada	81.5	0.8	33.6	94.5	91.5	79.6	58.2	57.2	72.5
Davanagere	96.9	2.3	22.4	78.7	71.3	58.1	26.6	38.8	68.9
Dharwad	86.9	1.7	6.8	71.2	79.8	48.2	24.6	20.7	68.4
Gadag	97.0	2.6	10.1	85.9	85.9	60.3	38.8	38.0	77.7
Gulbarga	73.7	13.6	8.2	78.9	78.9	46.8	22.9	26.9	81.3
Hassan	98.0	0.5	20.0	84.6	76.1	65.2	40.2	38.5	80.3
Haveri	94.0	2.3	12.3	84.0	81.9	59.0	50.2	42.4	74.9
Kodagu	89.9	1.7	23.8	89.7	89.7	77.0	53.1	48.1	86.7
Kolar	94.8	0.7	22.8	84.3	88.4	62.0	55.7	44.5	80.1
Koppal	93.0	3.4	13.4	63.8	69.3	46.9	15.9	17.2	67.8
Mandya	88.9	0.4	27.8	91.8	83.7	62.2	41.2	39.7	83.5
Mysore	88.0	3.9	19.6	86.5	86.5	53.9	32.5	22.7	83.1
Raichur	81.2	12.4	8.8	78.9	79.4	53.2	31.1	47.2	66.4
Shimoga	94.4	1.1	16.3	92.9	94.3	73.9	53.5	47.8	74.7
Tumkur	93.9	1.3	13.2	89.5	83.9	55.5	44.8	33.3	68.6
Udupi	89.7	0.7	36.7	93.8	94.6	87.6	66.7	49.6	80.5
Uttar Kannada	87.1	0.7	5.5	97.6	96.8	84.2	76.1	59.6	88.8
Total	89.9	3.6	18.1	83.4	83.0	60.6	41.1	39.8	76.6







	Anganwadi or Balwadi		PRIVATE SCHOOL	STD 1-2 : LEAF	RNING LEVELS	STD 3-5 : LEARNING LEVELS				
District	% Children (Age 3-4) in Anganwadi or pre-school	% Children (Age: 6-14) Out of School	% Children (Age: 6-14) in Private school	% Children (Std 1-2) who CAN READ letters, words or more	% Children (Std 1-2) who CAN RECOGNIZE NUMBERS (1-9) or more	% Children (Std 3-5) who CAN READ Level 1 (Std 1 Text) or more	% Children (Std 3-5) who CAN DO SUBTRACTION or more	% Children (Std 3-5) who CAN TELL TIME of both clocks	% Children (Std 3-5) who CAN DO CURRENCY TASKS	
Alappuzha*		0.1	56.4	100.0	100.0	90.3	85.8	72.4	89.4	
Ernakulam	96.0	0.4	81.6	99.2	99.2	88.8	78.0	69.5	86.4	
Kannur	89.4	0.1	57.5	100.0	100.0	87.1	78.8	98.4	98.8	
Kasaragod	85.9	0.7	31.6	93.9	90.7	84.8	77.1	71.3	90.1	
Kollam*		0.2	43.3	100.0	99.0	91.9	83.3	75.4	86.6	
Kozhikode	85.0	0.1	60.0	100.0	98.0	92.4	69.6	63.0	87.1	
Malappuram	68.2	0.0	41.9	97.2	97.7	76.4	64.9	54.8	87.2	
Palakkad	93.3	0.1	40.7	98.4	98.4	80.2	73.0	65.2	79.1	
Pathanamthitta	91.2	0.0	53.9	100.0	99.1	89.2	83.3	81.2	91.3	
Thiruvananthapuram	93.1	0.1	37.6	98.6	99.3	88.8	77.9	66.8	79.7	
Thrissur	93.8	0.4	49.9	98.5	93.5	89.0	78.6	98.7	98.3	
Wayanad	82.7	0.3	34.7	95.2	95.1	74.6	61.5	50.4	82.5	
Total	88.3	0.2	49.1	98.6	97.8	85.9	75.8	72.1	87.6	



<sup>\*</sup> Blank cells indicate insufficient data.



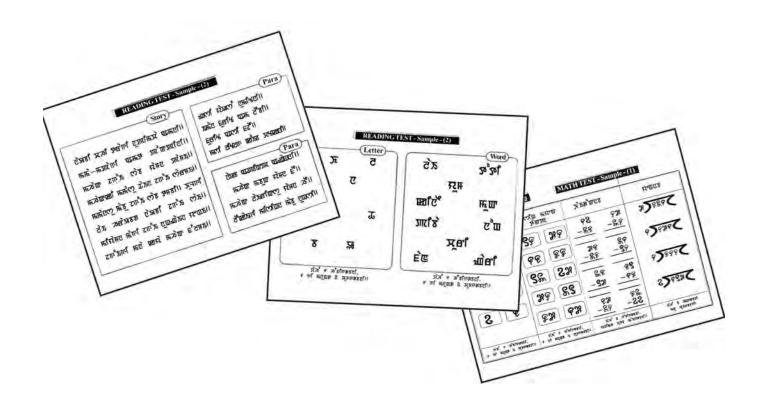
# MAHARASHTRA RURAL

	Anganwadi or Balwadi		PRIVATE SCHOOL	STD 1-2 : LEAR	RNING LEVELS		STD 3-5 : LEAR	NING LEVELS	
District	% Children (Age 3-4) in Anganwadi or pre-school	% Children (Age: 6-14) Out of School	% Children (Age: 6-14) in Private school	% Children (Std 1-2) who CAN READ letters, words or more	% Children (Std 1-2) who CAN RECOGNIZE NUMBERS (1-9) or more	% Children (Std 3-5) who CAN READ Level 1 (Std 1 Text) or more	% Children (Std 3-5) who CAN DO SUBTRACTION or more	% Children (Std 3-5) who CAN TELL TIME of both clocks	% Children (Std 3-5) who CAN DO CURRENCY TASKS
Ahmednagar	95.7	0.9	35.3	83.2	82.1	92.4	82.2	61.0	83.0
Akola	84.5	2.5	35.0	81.1	78.6	71.0	46.2	44.5	72.5
Amravati	95.3	0.3	38.0	77.6	75.4	69.2	32.6	29.4	51.3
Aurangabad	96.5	1.3	18.3	95.6	87.8	77.4	48.5	59.1	79.2
Bhandara	90.0	0.5	32.5	89.4	89.4	94.3	73.6	70.2	90.7
Beed	89.1	0.8	28.7	97.1	98.1	91.7	84.4	89.4	90.0
Buldana	98.8	0.7	29.3	99.4	98.3	98.3	97.2	94.4	97.2
Chandrapur	96.0	1.6	17.2	86.1	87.8	72.8	49.8	47.3	70.8
Dhule	91.0	1.4	33.0	98.1	94.8	70.7	37.1	50.1	69.5
Gadchiroli	89.0	8.1	22.8	79.9	78.5	68.1	39.8	41.3	72.5
Gondia	97.7	0.2	22.1	95.1	95.8	91.3	54.4	43.2	66.5
Hingoli	96.4	2.5	16.8	91.1	91.9	84.8	59.3	69.9	81.1
Jalgaon	99.3	1.2	16.9	99.4	98.7	94.7	49.8	79.5	82.0
Jalna	91.6	0.8	21.7	94.7	93.9	96.0	95.3	94.6	97.7
Kolhapur	87.1	1.4	26.7	91.6	90.9	82.6	62.3	57.5	71.4
Latur	96.1	2.6	29.6	89.5	89.9	78.5	65.5	57.3	71.5
Nagpur	95.4	1.0	49.3	86.4	86.4	79.9	58.9	38.8	75.6
Nanded	95.2	1.6	20.0	83.2	84.3	78.2	54.9	48.4	79.9
Nandurbar	97.9	7.9	25.2	82.1	83.4	70.4	50.9	47.6	66.8
Nashik	93.9	1.9	14.3	82.4	81.5	79.7	55.2	45.8	79.1
Osmanabad	98.5	0.0	29.8	91.0	92.3	93.9	69.1	65.2	80.3
Parbhani	84.8	4.7	22.7	93.3	91.4	79.4	60.7	63.4	80.7
Pune	89.3	0.9	16.8	95.5	94.4	89.0	66.2	55.3	82.0
Raigad	95.8	0.1	32.1	97.1	97.1	93.7	96.7	94.9	94.3
Ratnagiri	94.8	0.4	8.2	94.7	94.1	85.6	83.2	70.1	82.0
Sangli	85.7	0.4	39.6	99.4	96.6	87.2	66.1	56.6	85.0
Satara	86.2	1.0	33.7	99.1	98.1	95.2	85.5	58.0	88.4
Sindhudurg	85.0	0.3	4.5	97.8	97.8	98.8	88.2	77.3	84.7
Solapur	95.8	0.8	32.1	95.1	94.4	90.8	66.3	46.5	81.2
Thane	98.6	2.8	23.1	98.3	93.8	92.5	87.5	82.4	84.2
Wardha	95.1	0.0	36.8	89.6	91.2	69.8	41.2	50.3	67.6
Washim	85.8	1.5	30.4	83.3	85.9	77.6	42.8	41.9	71.0
Yavatmal	90.0	3.7	20.2	77.4	75.9	73.7	56.1	42.9	79.2
Total	93.6	1.5	25.9	91.1	90.1	85.3	66.4	60.9	80.3





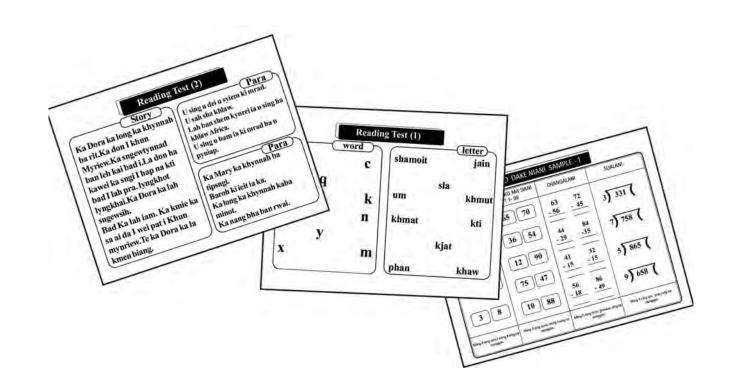
	Anganwadi or Balwadi		PRIVATE SCHOOL	STD 1-2 : LEAF	RNING LEVELS		STD 3-5 : LEAR	NING LEVELS	
District	% Children (Age 3-4) in Anganwadi or pre-school		% Children (Age: 6-14) in Private school	% Children (Std 1-2) who CAN READ letters, words or more	% Children (Std 1-2) who CAN RECOGNIZE NUMBERS (1-9) or more	% Children (Std 3-5) who CAN READ Level 1 (Std 1 Text) or more	% Children (Std 3-5) who CAN DO SUBTRACTION or more	% Children (Std 3-5) who CAN TELL TIME of both clocks	% Children (Std 3-5) who CAN DO CURRENCY TASKS
Bishnupur	63.3	3.7	71.4	93.8	95.4	77.6	77.5	50.7	91.2
Chandel	43.4	4.1	63.3	98.6	99.1	88.9	81.8	69.0	92.9
Churachandpur	37.7	4.1	80.3	100.0	100.0	92.2	93.5	69.0	91.8
Imphal East	63.1	1.2	63.5	93.0	94.8	73.5	68.1	69.3	93.7
Imphal West	97.5	0.7	73.5	99.0	99.0	91.5	91.9	66.3	95.0
Senapati	45.4	6.2	47.8	99.0	99.0	90.6	84.9	77.4	90.2
Tamenglong	53.4	4.7	65.5	97.0	97.2	68.0	63.9	46.4	86.5
Thoubal	69.4	0.5	49.4	91.8	98.2	60.9	69.6	49.8	84.3
Ukhrul	89.6	1.3	59.9	99.4	99.7	84.2	88.1	66.7	96.3
Total	59.7	2.6	63.7	96.7	98.0	80.3	80.2	63.3	91.3





### MEGHALAYA RURAL

	Anganwadi or Balwadi		PRIVATE SCHOOL	STD 1-2 : LEAR	RNING LEVELS	Std 3-5 : Learning levels				
District	% Children (Age 3-4) in Anganwadi or pre-school		% Children (Age: 6-14) in Private school	% Children (Std 1-2) who CAN READ letters, words or more	% Children (Std 1-2) who CAN RECOGNIZE NUMBERS (1-9) or more	% Children (Std 3-5) who CAN READ Level 1 (Std 1 Text) or more	% Children (Std 3-5) who CAN DO SUBTRACTION or more	% Children (Std 3-5) who CAN TELL TIME of both clocks	% Children (Std 3-5) who CAN DO CURRENCY TASKS	
East Garo Hill	58.3	6.3	29.0	99.5	99.1	62.3	60.1	48.2	74.3	
East Khasi Hill	83.6	2.4	68.9	86.7	90.9	83.3	62.8	49.8	81.4	
Jaintia Hill	100.0	0.2	41.1	92.1	95.1	62.7	75.1	58.0	69.4	
Ri Bhoi	83.8	5.3	40.7	69.6	74.9	68.6	64.7	49.8	75.9	
South Garo Hill	69.8	2.9	41.1	95.7	95.4	61.8	58.1	57.8	79.7	
West Garo Hill	62.8	8.1	42.7	86.1	89.9	56.8	57.5	48.6	82.5	
West Khasi Hill	97.8	0.0	38.8	99.5	98.3	68.9	62.5	62.9	78.0	
Total	77.2	3.1	45.6	90.3	92.7	66.6	64.5	54.7	76.9	





# MADHYA PRADESH RURAL

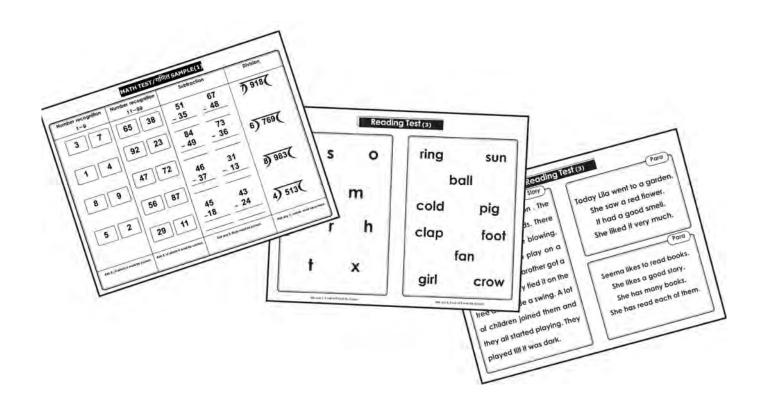
	Anganwadi or Balwadi		PRIVATE SCHOOL	STD 1-2 : LEAI	RNING LEVELS		STD 3-5 : LEAR	NING LEVELS	
District	% Children	% Children		% Children (Std 1-2) who CAN READ letters, words or more	% Children (Std 1-2) who CAN RECOGNIZE NUMBERS (1-9) or more	% Children (Std 3-5) who CAN READ Level 1 (Std 1 Text) or more	% Children (Std 3-5) who CAN DO SUBTRACTION or more	% Children (Std 3-5) who CAN TELL TIME of both clocks	% Children (Std 3-5) who CAN DO CURRENCY TASKS
Balaghat	94.4	0.8	25.1	96.8	97.2	75.9	54.9	43.0	75.5
Barwani	93.1	2.2	5.2	100.0	100.0	95.1	92.8	86.9	85.7
Betul	100.0	2.6	2.7	97.2	95.6	97.1	95.0	98.2	97.1
Bhind	95.2	0.5	10.9	97.7	96.7	85.9	86.1	95.9	97.9
Bhopal	91.7	2.5	25.3	98.5	98.8	97.8	96.5	38.7	59.8
Chhatarpur	98.9	1.4	9.6	96.7	95.1	95.0	86.4	83.3	94.0
Chhindwara	99.1	2.8	13.4	93.7	92.7	82.3	76.1	43.5	69.3
Damoh	90.5	0.4	7.9	90.7	90.7	96.1	85.6	44.4	96.5
Datia	98.0	0.5	21.1	94.5	91.7	74.8	48.7	43.8	77.5
Dewas	90.4	1.0	39.3	98.0	97.4	98.3	92.7	63.7	94.1
Dhar	84.4	2.0	19.9	100.0	100.0	99.3	98.6	32.4	94.1
Dindori	100.0	2.8	10.9	93.1	92.7	86.3	70.7	60.6	84.0
East Nimar	89.8	1.9	16.1	100.0	99.2	99.4	98.0	79.9	95.4
Guna	98.8	0.2	2.8	97.9	97.3	99.6	99.3	92.9	97.8
Gwalior	93.2	2.2	13.6	100.0	99.7	80.9	66.7	72.4	84.0
Harda	83.5	3.2	17.7	97.1	97.1	93.4	85.1	85.4	92.0
Hoshangabad	86.8	0.8	25.2	95.8	94.5	91.3	85.2	69.7	86.1
Indore	92.7	0.3	33.8	100.0	99.3	97.1	91.2	84.3	96.4
Jabalpur	89.0	2.6	18.0	94.7	93.8	91.6	79.0	73.7	84.8
Jhabua	86.2	6.8	3.5	97.0	95.0	95.8	94.3	72.6	93.6
Katni	72.8	1.6	9.5	97.5	97.5	98.3	96.8	20.5	83.3
Mandla	93.1	2.8	13.7	98.5	96.5	82.0	70.8	41.5	66.0
Mandsaur	80.5	2.7	42.1	97.8	97.3	99.3	99.6	75.7	99.3
Morena	98.0	1.5	9.2	98.9	99.3	95.2	92.3	86.0	96.7
Narsinhpur	81.8	0.2	20.2	96.0	92.8	94.2	86.4	79.3	80.3
Neemuch	96.3	0.4	21.1	97.6	94.8	96.9	88.4	89.7	83.2
Panna	89.7	1.5	33.3	94.9	95.7	89.9	85.1	62.5	77.0
Raisen	90.5	0.2	10.6	98.4	98.4	99.2	99.2	36.7	50.9
Rajgarh	84.5	3.6	17.8	99.0	98.3	95.6	88.3	87.4	88.0
Ratlam	100.0	0.8	17.3	97.4	97.4	90.5	88.3	98.4	97.8
Rewa*	100.0	1.1	25.4	97.7	95.4	96.2	92.6	70.3	91.3
Sagar	100.0	0.7	9.8	96.2	93.7	87.9	79.0	73.1	74.4
Satna	95.4	1.3	19.1	95.4	95.4	93.8	87.0	63.5	89.5
Sehore	100.0	0.6	29.2	96.7	95.7	93.8	80.2	76.0	82.3
Seoni	90.4	1.8	13.5	97.8	96.3	70.0	57.1	51.1	63.1
Shahdol	85.8	0.8	9.3	93.8	92.5	78.6	72.0	85.2	94.2
Shajapur	70.9	4.2	28.5	94.1	93.3	90.2	81.1	68.4	91.3
Sheopur	84.9	5.9	13.0	96.1	95.8	76.2	65.0	34.7	69.7
Shivpuri	95.3	2.8	5.7	94.4	91.6	90.3	88.1	90.9	89.2
Sidhi	86.3	2.3	13.1	93.1	92.4	94.0	88.5	76.1	83.3
Tikamgarh	70.7	2.4	7.0	93.3	90.5	88.5	84.7	89.3	93.9
Ujjain	92.1	2.4	37.4	97.5	97.1	99.7	99.4	24.3	99.7
Umaria	100.0	2.4	5.7	95.5	95.5	94.4	91.5	89.1	81.7
Vidisha	99.3	0.8	9.3	95.8	95.2	89.6	84.7	87.1	86.0
West Nimar	88.7	3.6	21.0	97.2	98.0	97.3	97.6	97.1	98.3
Total	91.1	1.9	16.2	96.6	95.7	91.7	85.9	70.5	98.3 87.2
iotat	91.1	1.9	10.2	90.0	95./	91./	65.9	70.5	07.2

<sup>\*</sup> Blank cells indicate insufficient data.



### NAGALAND RURAL

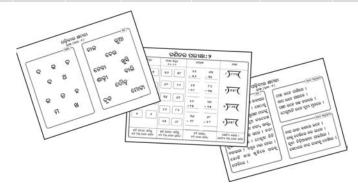
	Anganwadi or Balwadi		PRIVATE SCHOOL	STD 1-2 : LEAR	RNING LEVELS	STD 3-5 : LEARNING LEVELS			
District	% Children (Age 3-4) in Anganwadi or pre-school		% Children (Age: 6-14) in Private school	% Children (Std 1-2) who CAN READ letters, words or more	% Children (Std 1-2) who CAN RECOGNIZE NUMBERS (1-9) or more	% Children (Std 3-5) who CAN READ Level 1 (Std 1 Text) or more	% Children (Std 3-5) who CAN DO SUBTRACTION or more	% Children (Std 3-5) who CAN TELL TIME of both clocks	% Children (Std 3-5) who CAN DO CURRENCY TASKS
Dimapur	89.8	1.4	62.1	99.5	96.2	79.7	78.7	66.8	91.0
Kiphire	40.0	3.6	23.2	99.8	100.0	82.1	72.6	63.7	84.3
Logleng	90.4	19.4	25.2	97.1	97.1	25.9	24.8	54.2	49.7
Mokokchung	21.4	5.6	22.2	100.0	100.0	65.9	78.0	82.4	84.1
Mon	52.9	6.2	42.1	89.6	90.8	73.8	74.2	82.7	90.0
Peren	78.3	2.7	52.2	100.0	100.0	89.9	86.4	93.2	96.7
Phek	46.7	2.3	47.6	90.6	92.6	66.7	77.2	69.8	90.7
Tuensang	85.3	6.6	30.6	97.6	96.5	61.0	46.5	71.9	85.3
Wokha	77.9	3.8	31.4	97.7	98.8	82.1	56.2	52.7	66.5
Zunheboto	100.0	2.6	23.7	100.0	100.0	53.1	43.2	47.2	83.4
Total	70.5	4.5	41.6	96.3	96.3	71.7	68.6	70.4	86.0





# **ORISSA** RURAL

	Anganwadi or Balwadi		PRIVATE SCHOOL	STD 1-2 : LEAI	RNING LEVELS		STD 3-5 : LEAR	NING LEVELS	
District	% Children (Age 3-4) in Anganwadi or pre-school		% Children (Age: 6-14) in Private school	% Children (Std 1-2) who CAN READ letters, words or more	% Children (Std 1-2) who CAN RECOGNIZE NUMBERS (1-9) or more	% Children (Std 3-5) who CAN READ Level 1 (Std 1 Text) or more	% Children (Std 3-5) who CAN DO SUBTRACTION or more	% Children (Std 3-5) who CAN TELL TIME of both clocks	% Children (Std 3-5) who CAN DO CURRENCY TASKS
Anugul	72.9	11.2	5.7	77.2	80.2	65.4	56.5	63.1	84.3
Balangir	76.8	9.5	4.8	64.7	58.9	62.2	39.1	46.4	71.4
Baleshwar	74.7	2.5	3.0	88.9	82.3	75.5	64.6	73.0	88.8
Bargarh	94.6	8.8	4.2	89.8	89.8	74.4	64.7	58.0	73.9
Boudh	80.9	7.0	2.7	67.9	64.2	62.4	36.1	39.0	67.3
Bhadrak	95.0	0.6	4.5	96.2	93.5	79.4	69.4	52.6	81.1
Cuttack	71.3	3.9	6.3	91.6	88.7	80.8	66.3	55.9	77.8
Deogarh	78.6	5.0	6.0	73.5	71.9	60.5	43.9	38.4	74.9
Dhenkanal	84.4	2.8	1.3	78.8	81.2	61.8	40.5	48.3	75.3
Gajapati	85.4	11.0	9.3	72.7	70.4	63.1	58.7	65.5	72.0
Ganjam	54.2	5.6	5.2	72.7	75.0	66.6	58.1	49.2	70.0
Jagatsinghapur	81.7	2.6	6.5	90.9	87.6	80.6	66.7	47.3	73.3
Jajapur	63.5	2.0	8.2	87.6	86.6	79.4	76.7	62.2	85.3
Jharsuguda	94.3	5.2	4.7	65.8	63.9	63.7	49.8	46.1	69.5
Kalahandi	70.9	4.3	2.6	75.6	71.5	67.5	54.4	49.8	80.7
Kandhamal	63.0	9.1	1.9	62.8	64.2	60.9	50.3	39.8	64.1
Kendrapara	67.7	3.0	6.1	74.4	71.7	76.0	62.2	52.1	68.6
Kendujhar	68.1	7.7	6.8	52.9	50.7	54.6	43.5	30.1	44.0
Khordha	89.2	4.8	3.8	92.7	90.7	78.8	74.1	68.1	80.8
Koraput	43.1	17.0	3.4	77.2	73.6	58.5	53.2	56.3	58.3
Malkangiri	65.0	21.9	2.6	83.0	76.8	61.0	66.2	65.8	69.3
Mayurbhanj	83.9	14.9	2.3	73.8	74.8	68.5	52.9	55.9	72.7
Nabarangapur	92.6	16.3	2.1	73.6	70.6	67.0	46.7	64.1	78.9
Nayagarh	89.3	6.3	3.5	79.3	78.1	78.3	70.2	48.9	70.0
Nuapada	74.1	8.0	2.3	58.2	54.5	47.8	31.9	46.4	69.6
Puri	87.9	1.0	3.5	85.1	80.2	84.3	75.7	67.9	82.1
Rayagada	51.7	17.7	2.5	65.4	58.3	50.6	29.7	61.1	67.4
Sambalpur	83.5	5.7	5.1	70.1	66.0	54.9	40.6	47.3	74.6
Sonapur	82.8	7.5	2.6	83.6	81.3	56.4	41.1	47.5	72.7
Sundargarh*		4.8	9.7	86.8	84.1	69.8	47.3	43.1	63.9
Total	76.5	7.2	4.5	78.1	76.0	69.4	57.4	54.3	74.2

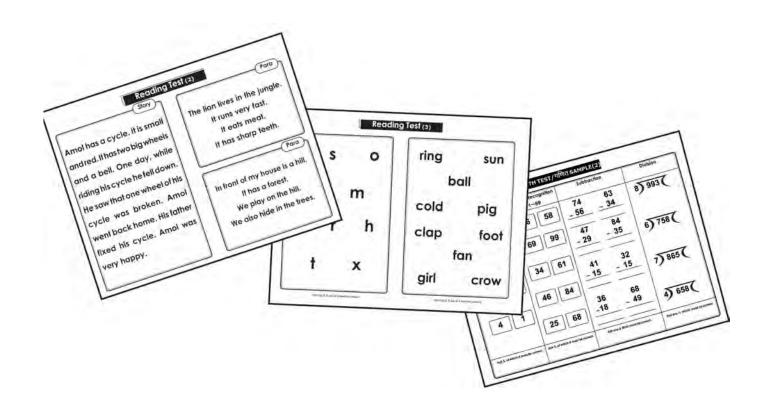


<sup>\*</sup> Blank cells indicate insufficient data.



# PUDUCHERRY RURAL


	Anganwadi or Balwadi		PRIVATE SCHOOL	STD 1-2 : LEARNING LEVELS		Std 3-5 : Learning levels			
District			% Children (Age: 6-14) in Private school	% Children (Std 1-2) who CAN READ letters, words or more	% Children (Std 1-2) who CAN RECOGNIZE NUMBERS (1-9) or more	% Children (Std 3-5) who CAN READ Level 1 (Std 1 Text) or more	% Children (Std 3-5) who CAN DO SUBTRACTION or more	% Children (Std 3-5) who CAN TELL TIME of both clocks	% Children (Std 3-5) who CAN DO CURRENCY TASKS
Karaikal	98.9	0.0	20.7	75.2	84.6	72.5	69.6	96.9	92.8
Puducherry	95.9	0.8	26.0	73.1	76.6	41.8	15.2	47.8	72.0
Total	96.6	0.6	24.7	73.5	78.3	49.8	29.3	60.6	77.5





# PUNJAB RURAL

	Anganwadi or Balwadi		PRIVATE SCHOOL	STD 1-2 : LEAR	RNING LEVELS	STD 3-5 : LEARNING LEVELS				
District	% Children (Age 3-4) in Anganwadi or pre-school		% Children (Age: 6-14) in Private school	% Children (Std 1-2) who CAN READ letters, words or more	% Children (Std 1-2) who CAN RECOGNIZE NUMBERS (1-9) or more	% Children (Std 3-5) who CAN READ Level 1 (Std 1 Text) or more	% Children (Std 3-5) who CAN DO SUBTRACTION or more	% Children (Std 3-5) who CAN TELL TIME of both clocks	% Children (Std 3-5) who CAN DO CURRENCY TASKS	
Amritsar*		2.1	48.7	91.4	87.5	65.6	57.5	45.0	66.2	
Bhatinda	71.4	2.5	39.3	94.4	89.3	69.3	72.6	61.5	85.0	
Faridkot	94.6	3.2	47.1	91.6	86.8	72.8	67.4	43.1	69.2	
Fatehgarh Sahib	87.8	2.4	27.7	86.7	87.7	75.2	67.6	42.0	74.0	
Firozpur	73.3	4.8	39.4	84.3	83.3	68.4	60.6	53.5	60.5	
Gurdaspur	79.7	1.4	56.6	94.6	91.2	74.9	75.4	70.1	75.6	
Hoshiarpur	89.7	1.1	42.7	88.5	90.8	82.4	79.8	49.8	72.9	
Jalandhar	80.4	2.2	39.0	78.7	77.7	66.5	50.2	38.7	62.0	
Kapurthala	71.2	7.1	36.3	86.5	82.6	73.0	66.7	47.4	66.4	
Ludhiana	64.3	0.9	38.7	80.5	78.5	72.0	68.0	49.1	82.9	
Mansa	66.0	3.6	37.6	84.3	83.5	68.2	59.8	44.9	62.0	
Moga	73.2	3.9	39.5	78.5	74.5	65.0	62.4	50.7	69.5	
Muktsar	77.8	7.1	27.6	83.5	78.0	62.4	60.9	50.3	64.0	
Nawashehar( SBS Nagar)	98.1	1.5	29.3	68.6	73.8	64.7	63.0	41.8	75.3	
Patiala	91.1	2.0	48.8	88.9	88.4	62.5	49.3	41.9	67.1	
Rupnagar	87.4	1.9	36.8	88.6	83.2	75.4	78.2	62.4	79.0	
Sangrur*		2.0	45.6	88.1	86.0	69.0	56.7	41.8	58.3	
SAS Nagar	78.9	1.6	39.3	87.8	89.2	80.5	76.4	48.9	64.9	
TarnTaran*		5.2	30.8	88.3	91.0	53.1	51.0	71.7	84.4	
Total	80.1	2.7	41.7	86.2	84.6	69.7	64.2	50.9	70.2	



<sup>\*</sup> Blank cells indicate insufficient data.



# RAJASTHAN RURAL

	Anganwadi or Balwadi		PRIVATE SCHOOL	STD 1-2 : LEAR	RNING LEVELS	Std 3-5 : Learning levels			
District	% Children (Age 3-4) in Anganwadi or pre-school		% Children (Age: 6-14) in Private school	% Children (Std 1-2) who CAN READ letters, words or more	% Children (Std 1-2) who CAN RECOGNIZE NUMBERS (1-9) or more	% Children (Std 3-5) who CAN READ Level 1 (Std 1 Text) or more	% Children (Std 3-5) who CAN DO SUBTRACTION or more	% Children (Std 3-5) who CAN TELL TIME of both clocks	% Children (Std 3-5) who CAN DO CURRENCY TASKS
Ajmer	60.2	6.1	32.1	64.9	67.7	47.8	33.2	32.0	64.2
Alwar	59.7	4.9	51.2	51.3	64.4	62.9	47.2	30.2	71.2
Banswara	79.1	11.3	14.0	60.7	56.2	49.4	24.1	43.4	57.5
Baran	79.8	9.0	21.9	60.9	65.4	58.6	49.6	61.9	79.5
Barmer	38.8	11.4	10.5	69.0	69.3	68.4	53.3	65.9	74.5
Bharatpur	69.1	8.2	53.8	71.0	67.1	62.1	57.5	48.8	68.3
Bhilwara	61.3	7.2	16.2	60.1	64.1	56.9	35.7	42.2	79.2
Bikaner	62.7	8.9	24.9	72.3	67.5	77.8	63.5	58.0	72.2
Bundi	80.3	6.4	28.5	71.9	81.9	66.9	52.1	54.2	77.3
Chittaurgarh	96.3	11.8	10.3	56.5	58.4	52.6	37.2	49.2	69.9
Churu	53.6	6.8	35.9	62.6	59.1	67.3	50.7	57.1	69.4
Dausa	72.1	4.4	42.0	79.1	75.1	69.8	52.1	33.8	62.2
Dhaulpur	37.7	4.6	37.4	48.3	54.4	47.4	38.2	35.5	74.0
Dungarpur	23.0	3.9	14.4	60.3	58.7	58.0	37.6	41.1	57.2
Ganganagar*		4.5	51.6	68.7	71.7	79.3	71.0	51.0	69.4
Hanumangarh	69.3	3.3	59.3	81.6	81.4	82.4	74.9	59.3	82.4
Jaipur	76.8	1.6	56.6	80.8	79.8	73.5	59.3	37.0	70.8
Jaisalmer	60.5	15.0	12.4	60.0	62.6	60.7	54.8	53.2	67.2
Jalor	55.0	14.5	15.8	83.3	81.2	60.3	55.3	59.9	63.2
Jhalawar	65.9	10.1	24.7	53.9	54.3	44.2	28.4	23.4	48.5
Jhunjhunu	57.8	1.0	42.4	77.7	74.3	66.0	56.2	52.3	67.1
Jodhpur	48.6	12.1	31.2	65.4	69.1	59.7	40.9	52.9	69.6
Karauli	58.8	13.0	35.4	62.3	63.9	63.6	53.9	50.5	68.0
Kota	41.2	4.4	52.6	77.3	78.6	66.5	50.8	36.5	74.4
Nagaur	57.6	3.0	47.8	80.2	77.4	63.4	47.4	39.5	60.3
Pali	62.1	7.4	19.5	47.3	55.8	47.5	33.2	39.3	56.8
Rajsamand	86.3	4.8	13.9	57.7	60.9	54.6	32.4	41.6	72.5
Sawai Madhopur	91.9	5.3	31.1	75.6	74.5	72.1	59.7	69.9	70.6
Sikar	53.3	1.7	56.2	68.4	60.7	59.3	50.0	31.2	55.7
Sirohi	74.1	10.5	4.3	56.2	60.4	47.1	47.5	57.2	57.8
Tonk	44.6	9.4	40.3	84.3	80.3	77.2	61.4	43.8	69.9
Udaipur	63.5	10.0	11.2	60.2	55.3	58.6	36.2	56.4	71.3
Total	62.4	7.1	32.7	66.0	66.8	62.0	47.6	47.0	67.6

<sup>\*</sup> Blank cells indicate insufficient data.



### SIKKIM RURAL

#### **TESTING TOOL FOR READING**

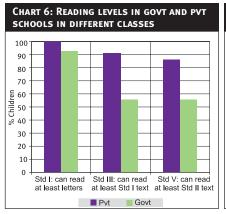
#### **TELLING TIME AND TASKS WITH CURRENCY**

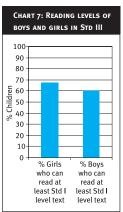


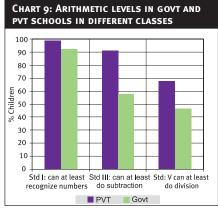


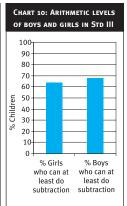
TABLE 6: % CHILDREN IN DIFFERENT CLASSES WHO CAN									
Std.	Tell time	Do currency tasks							
I	11.4	30.3							
Ш	31.1	60.9							
III	47.7	75.5							
IV	67.8	84.6							
٧	78.3	89.7							
VI	87.5	91.3							
VII	86.2	87.7							
VIII	87.2	89.6							
TOTAL	59.2	75.0							

#### COMPARISION OF READING AND ARITHMETIC LEVELS 2008







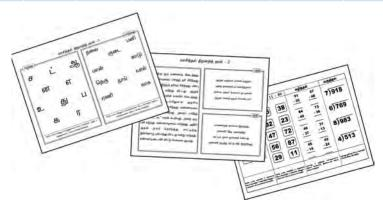


	Anganwadi or Balwadi		PRIVATE SCHOOL	STD 1-2 : LEAF	RNING LEVELS	Std 3-5 : Learning levels			
District			% Children (Age: 6-14) in Private school	% Children (Std 1-2) who CAN READ letters, words or more	% Children (Std 1-2) who CAN RECOGNIZE NUMBERS (1-9) or more	% Children (Std 3-5) who CAN READ Level 1 (Std 1 Text) or more	% Children (Std 3-5) who CAN DO SUBTRACTION or more	% Children (Std 3-5) who CAN TELL TIME of both clocks	% Children (Std 3-5) who CAN DO CURRENCY TASKS
East	65.4	3.0	29.6	94.7	94.0	78.8	79.5	55.5	75.2
North	93.7	1.7	27.0	98.9	100.0	61.4	72.4	53.8	89.7
South	100.0	1.1	17.6	97.2	97.8	77.0	74.5	77.9	93.6
West	45.6	6.8	20.5	97.2	97.2	74.7	76.8	67.9	82.1
Total	70.4	3.3	24.2	96.5	96.5	75.8	76.8	64.7	83.4



# TAMIL NADU RURAL

	Anganwadi or Balwadi	OUT OF SCHOOL	PRIVATE SCHOOL	Std 1-	2 : LEARNING L	EVELS	SтD 3-	5 : LEARNING L	EVELS
District	% Children (Age 3-4) in Anganwadi or pre-school		% Children (Age: 6-14) in Private school	% Children (Std 1-2) who CAN READ letters, words or more	% Children (Std 1-2) who CAN RECOGNIZE NUMBERS (1-9) or more	% Children (Std 3-5) who CAN READ Level 1 (Std 1 Text) or more	% Children (Std 3-5) who CAN DO SUBTRACTION or more	% Children (Std 3-5) who CAN TELL TIME of both clocks	% Children (Std 3-5) who CAN DO CURRENCY TASKS
Ariyalur	90.7	0.1	14.9	54.5	69.7	31.2	26.5	21.5	61.7
Coimbatore	83.6	0.9	19.6	49.1	58.5	50.2	40.0	32.1	61.1
Cuddalore	88.9	0.8	34.3	51.9	57.3	47.8	40.7	41.3	60.1
Dharmapuri	76.5	0.3	12.2	48.9	55.0	46.9	50.0	47.4	67.5
Dindigul	91.7	1.2	12.5	52.9	63.9	25.3	20.3	25.8	64.7
Erode*		0.6	14.0	55.3	67.0	40.9	34.0	29.5	36.3
Kancheepuram	95.2	0.1	21.3	49.4	58.0	44.4	30.1	32.3	48.1
Kanniyakumari	100.0	0.1	43.0	47.5	57.0	41.5	42.0	36.6	34.1
Karur	89.8	1.5	27.2	58.8	68.7	53.3	39.6	23.0	58.9
Madurai	97.0	1.3	15.4	54.1	59.9	33.9	31.8	33.0	71.1
Nagapattinam	93.2	0.4	17.1	38.6	53.1	32.7	27.5	31.4	65.7
Namakkal	88.1	0.2	20.1	65.1	68.6	48.7	49.0	39.3	60.0
Perambalur	85.0	1.6	27.5	57.9	76.8	35.2	23.3	27.5	69.1
Pudukkottai	96.5	1.3	10.8	46.8	50.5	41.8	25.8	28.0	75.7
Ramanathapuram	93.6	0.4	22.2	60.4	63.5	49.5	46.0	39.9	69.7
Salem*		1.2	26.8	50.0	47.2	31.3	38.0	15.3	18.3
Sivaganga	89.3	0.7	12.8	56.5	59.7	63.9	58.6	65.6	78.2
Thanjavur	90.8	1.0	21.4	43.0	63.0	37.1	17.9	24.0	63.3
The Nilgiris	68.9	0.2	57.6	48.5	52.6	56.6	58.5	76.9	74.4
Theni	88.2	0.5	17.9	41.2	50.0	38.7	32.2	39.3	56.9
Thiruvallur	91.8	0.0	31.1	61.3	74.3	48.5	34.7	42.8	76.8
Thiruvarur	86.8	0.4	16.1	57.1	67.7	32.8	30.5	32.3	62.6
Thoothukkudi	85.7	0.6	36.5	57.1	61.1	67.8	47.5	58.9	78.6
Tiruchirappalli	89.8	0.4	22.5	81.8	88.9	74.0	60.4	57.0	73.9
Tirunelveli	91.0	0.8	32.7	71.5	72.4	65.7	45.3	51.6	57.0
Tiruvannamalai	87.2	0.7	14.4	54.5	65.9	52.3	26.6	26.4	70.4
Vellore	95.9	0.3	18.3	51.1	67.9	48.3	35.1	29.2	82.0
Viluppuram	96.5	0.0	9.4	58.1	60.8	25.9	14.9	24.2	68.1
Virudhnagar	92.3	1.7	25.8	63.0	67.9	56.4	47.0	46.4	71.4
Total	89.4	0.6	20.6	54.7	62.6	45.7	36.3	35.8	63.2



<sup>\*</sup> Blank cells indicate insufficient data.



### TRIPURA RURAL

### **ARITHMETIC LEVEL**

### ARITHMETIC


TABLE 5	: CLASS-W	ISE % CHILD	REN WHO C	AN			
Std.	Nothing	Recognize	Numbers	Subtract	Divide	Total	
Stu.	Nothing	1-9	10-99	Jubliaci	Divide	iolal	
1	33.6	31.8	25.9	7.1	1.7	100	
П	10.1	20.8	44.3	20.2	4.7	100	
III	3.0	22.3	42.7	29.0	3.0	100	
IV	3.7	17.9	30.9	35.6	11.8	100	
V	2.7	10.7	25.2	41.9	19.6	100	
VI	0.3	4.6	20.3	41.2	33.5	100	
VII	0.2	2.9	18.2	35.6	43.1	100	
VIII	0.5	1.0	7.5	22.7	68.3	100	
TOTAL	6.0	13.5	26.8	30.0	23.7	100	

Each cell shows the highest level of arithmetic achieved by a child. Thus a child who can do division can do subtraction, can recognize numbers 10 to 99 and 1 to 9.



### **TELLING TIME AND TASKS WITH CURRENCY**

-	TABLE 6: % CHILDREN IN DIFFERENT CLASSES WHO CAN								
Std.	Tell time	Do currency tasks							
ı	9.0	30.0							
II	19.1	54.5							
III	27.8	69.7							
IV	41.5	80.8							
٧	53.9	85.9							
VI	71.2	92.3							
VII	78.0	94.6							
VIII	86.2	97.7							
TOTAL	49.5	77.1							



	Anganwadi or Balwadi		PRIVATE SCHOOL	STD 1-2: LEARNING LEVELS STD 3-5: LEARNING LEVELS					
District	% Children (Age 3-4) in Anganwadi or pre-school		% Children (Age: 6-14) in Private school	% Children (Std 1-2) who CAN READ letters, words or more	% Children (Std 1-2) who CAN RECOGNIZE NUMBERS (1-9) or more	% Children (Std 3-5) who CAN READ Level 1 (Std 1 Text) or more	% Children (Std 3-5) who CAN DO SUBTRACTION or more	% Children (Std 3-5) who CAN TELL TIME of both clocks	% Children (Std 3-5) who CAN DO CURRENCY TASKS
Dhalai	80.9	2.5	1.7	82.1	79.3	58.4	51.5	33.7	73.0
North	83.2	2.4	1.6	78.1	75.9	39.4	44.9	33.8	73.3
South	93.1	13.3	1.3	92.2	93.7	75.8	41.2	45.5	65.3
West	96.7	0.8	3.4	74.3	75.7	58.9	48.4	43.8	84.7
Total	90.1	4.3	2.4	78.9	78.8	56.7	47.0	40.8	78.6

# **UTTAR PRADESH RURAL**



Obstrict         (Age 3-M) (Agranwal) or reschool         (Age 6-4) (Agranwal) or reschool         (Sec 6-1) (Agranwal) or reschool         (Sich 1-2) (No CAN) or reschool         (Sick 1-2) (No CAN) who CAN (Mo CAN) (Mo CAN) (Mo CAN)         (Sick 1-35) (No CAN) who CAN (Mo CAN)         (Sick 1-35) (No CAN) (Mo		Anganwadi or Balwadi		PRIVATE SCHOOL	STD 1-2 : LEAF	RNING LEVELS		STD 3-5: LEARNING LEVELS				
Agra         49.6         8.5         43.7         56.2         58.2         45.6         35.5         37.9         65.2         69.7           Alligarh         72.5         3.8         39.2         55.2         53.5         66.3         48.9         50.2         69.7           Allahabad         57.0         3.8         43.8         52.0         56.6         44.0         28.8         17.1         50.8           AmbedkarNagar         55.7         3.8         43.8         56.6         62.8         50.4         31.5         30.8         68.1           Auraya         68.1         3.5         31.4         56.3         53.4         39.8         21.0         27.8         54.5           Baphrait         72.5         2.6         39.3         74.2         76.2         76.3         66.5         55.8         74.5           Bahraich         43.2         16.5         19.4         47.6         49.1         35.4         17.4         29.9         62.0           Baltia         72.6         35.5         37.2         71.0         67.8         65.9         59.2         22.0         76.9           Bardampur         77.3         8.7	District	(Age 3-4) in Anganwadi or	(Age: 6-14) Out of	(Age: 6-14) in <b>Private</b>	(Std 1-2) who CAN READ letters,	(Std 1-2) who CAN RECOGNIZE NUMBERS (1-9)	(Std 3-5) who CAN READ Level 1 (Std 1 Text) or	(Std 3-5) who CAN DO SUBTRACTION	(Std 3-5) who CAN TELL TIME of both	% Children (Std 3-5) who CAN DO CURRENCY TASKS		
Aligarh         72.5         3.8         39.2         55.2         53.5         66.3         48.9         50.2         69.7           Allahabad         57.0         3.9         39.8         52.0         56.6         44.0         28.8         17.1         50.8           AmabedkarlNagar         55.7         3.8         43.8         56.6         62.8         50.4         31.5         30.8         68.1           Auralya         68.1         3.5         51.4         55.3         53.4         39.8         21.0         27.8         54.3           Azangarh         55.0         55.0         45.4         61.8         59.6         50.0         34.8         19.1         62.0           Baltaghat         72.5         2.6         39.3         74.2         76.2         76.3         66.5         55.8         74.5           Baltalia         72.6         35.3         37.2         71.0         67.8         65.9         59.2         52.0         76.9           Baltalia         72.6         31.2         19.3         33.6         45.0         49.8         39.5         21.7         46.7         60.0           Barrelly         76.5         5.1 <td>Agra</td> <td>49.6</td> <td>8.5</td> <td>43.7</td> <td>56.2</td> <td></td> <td>45.6</td> <td>35.5</td> <td>37.9</td> <td>65.2</td>	Agra	49.6	8.5	43.7	56.2		45.6	35.5	37.9	65.2		
AmbedkarNagar         55.7         3.8         43.8         56.6         62.8         50.4         31.5         30.8         68.1           Auralya         68.1         3.5         31.4         56.3         53.4         39.8         21.0         27.8         54.3           Azamgarh         55.0         55.0         45.4         61.8         59.6         50.0         34.8         19.1         62.0           Baphat         72.5         2.6         39.3         74.2         76.2         76.3         66.5         55.8         74.5           Bahlian         72.6         3.5         37.2         71.0         67.8         65.9         59.2         52.0         76.9           Ballia         72.6         3.5         37.2         71.0         67.8         65.9         59.2         52.0         76.9           Ballian         72.6         3.5         37.2         71.0         67.8         65.9         59.2         52.0         76.9           Balliand         63.0         3.2         121.1         69.1         64.1         53.5         36.8         47.9         70.7           Barbanki         52.9         13.3         33.6	Aligarh	72.5	3.8	39.2	55.2	53.5	66.3	48.9	50.2	69.7		
Auralya         68.1         3.5         31.4         56.3         53.4         39.8         21.0         27.8         54.3           Azamgarh         55.0         5.0         45.4         61.8         59.6         50.0         34.8         19.1         62.0           Baghpat         72.5         2.6         39.3         74.2         76.2         76.3         66.5         55.8         74.5           Balramch         43.2         16.5         19.4         47.6         49.1         35.4         17.4         29.9         62.6           Balliam         72.6         3.5         37.2         71.0         67.8         65.9         59.2         52.0         76.9           Balliampur         77.3         8.7         25.1         59.3         56.4         27.6         21.7         46.7         60.0           Bardadak         62.9         10.3         33.6         45.0         49.8         39.5         21.3         23.9         70.7           Barabanki         52.9         10.3         33.6         45.0         49.8         39.5         21.3         23.9         70.7           Baribilor         76.5         5.1         27.5	Allahabad	57.0	3.9	39.8	52.0	56.6	44.0	28.8	17.1	50.8		
Azamgath 55.0 5.0 45.4 61.8 59.6 50.0 34.8 19.1 62.0 Baghpat 72.5 2.6 39.3 74.2 76.2 76.3 66.5 55.8 74.5 Bahraich 43.2 16.5 19.4 47.6 49.1 35.4 17.4 29.9 62.6 Baltian 72.6 3.5 37.2 71.0 67.8 65.9 59.2 52.0 76.9 Baltiam 72.6 3.5 37.2 71.0 67.8 65.9 59.2 52.0 76.9 Baltiam 77.3 8.7 25.1 59.3 56.4 27.6 21.7 46.7 60.0 Banda 63.0 3.2 12.1 69.1 64.1 53.5 36.8 47.9 70.7 Bardami 52.9 10.3 33.6 45.0 49.8 39.5 21.3 23.9 56.0 Barealmki 52.9 10.3 33.6 45.0 49.8 39.5 21.3 23.9 56.0 Barealmki 52.9 10.3 33.6 45.0 49.8 39.5 21.3 23.9 56.0 Bareilly 76.5 5.1 27.5 61.9 62.8 57.2 41.8 52.1 74.9 Basti 53.9 2.9 31.3 53.7 55.8 50.4 34.0 28.2 63.0 Bijnor 90.7 3.6 52.5 77.5 75.9 62.5 46.9 39.8 71.0 Budaun* 6.9 27.4 67.6 64.6 46.1 25.2 54.4 82.0 Bulandshahar 45.7 1.9 35.9 82.4 76.1 67.8 50.2 42.7 59.1 Chandauli 54.4 6.0 28.8 58.1 53.0 45.3 28.4 16.9 50.1 Chitrakoot 92.3 5.9 21.9 60.4 60.4 60.4 35.6 23.5 32.7 59.2 Deoria 77.6 3.1 48.0 66.5 63.8 53.7 35.8 27.4 32.9 49.9 Elawah 76.9 3.1 28.3 76.5 71.7 53.2 33.4 33.9 71.2 Elawah 76.9 3.1 28.3 76.5 71.7 53.2 33.4 33.9 71.2 Elawah 76.9 3.1 28.3 76.5 71.7 53.2 33.4 33.9 71.2 Elawah 76.9 3.1 28.3 76.5 71.7 53.2 33.4 33.9 71.2 Elawah 76.9 3.1 28.3 76.5 71.7 53.2 33.4 33.9 71.2 Elawah 76.9 3.1 28.3 76.5 71.7 53.2 33.4 33.9 71.2 Elawah 76.9 3.1 28.3 76.5 71.7 53.2 33.4 33.9 71.2 Elawah 76.9 3.1 28.3 76.5 71.7 53.2 33.4 33.9 71.2 Elawah 76.9 3.1 28.3 76.5 71.7 53.2 33.4 33.9 71.2 Elawah 76.9 3.1 28.3 76.5 71.7 53.2 33.4 33.9 71.2 Fatexhpur 62.1 8.9 29.7 60.2 52.1 51.3 33.6 37.4 35.5 56.6 Gautam Budha Nagar 58.4 43.3 65.6 69.3 71.0 71.9 53.0 35.1 75.6 Ghazipur 91.6 0.3 49.5 70.0 66.9 70.7 53.7 51.7 85.5 Godad 74.4 3.0 32.3 65.7 67.4 67.4 61.2 41.6 44.8 60.4 60.4 60.4 60.4 60.4 60.4 60.4 60.4	AmbedkarNagar	55.7	3.8	43.8	56.6	62.8	50.4	31.5	30.8	68.1		
Baghpat         72.5         2.6         39.3         74.2         76.2         76.3         66.5         55.8         74.5           Bahraich         43.2         16.5         19.4         47.6         49.1         35.4         17.4         29.9         62.6           Ballia         72.6         3.5         37.2         71.0         67.8         65.9         59.2         52.0         76.9           Barlampur         77.3         8.7         25.1         59.3         56.4         27.6         21.7         46.7         60.0           Bardad         63.0         3.2         12.1         69.1         64.1         53.5         36.8         47.9         70.7           Barally         76.5         51.0         27.5         61.9         62.8         57.2         41.8         52.1         74.9           Basti         53.9         2.9         31.3         53.7         55.8         50.4         43.4         28.2         63.0           Bilginor         90.7         3.6         52.5         77.5         75.9         62.5         46.9         39.8         71.0           Bulandshahar         45.7         1.9         35.9 <t< td=""><td>Auraiya</td><td>68.1</td><td>3.5</td><td>31.4</td><td>56.3</td><td>53.4</td><td>39.8</td><td>21.0</td><td>27.8</td><td>54.3</td></t<>	Auraiya	68.1	3.5	31.4	56.3	53.4	39.8	21.0	27.8	54.3		
Bahraich         43.2         16.5         19.4         47.6         49.1         35.4         17.4         29.9         62.6           Ballia         72.6         3.5         37.2         71.0         67.8         65.9         59.2         52.0         76.9           Balrampur         77.3         8.7         25.1         59.3         56.4         27.6         21.7         46.7         60.0           Banda         63.0         3.2         12.1         69.1         64.1         53.5         36.8         47.9         70.7           Barabanki         52.9         10.3         33.6         45.0         49.8         39.5         21.3         23.9         56.0           Barelly         76.5         5.1         27.5         61.9         62.8         57.2         41.8         52.1         74.9           Basti         53.9         2.9         21.3         53.7         55.8         50.4         34.0         28.2         63.0           Basti         53.0         6.9         27.4         67.6         64.6         46.1         25.2         54.4         82.0           Bulandshhar         45.7         1.9         35.9         8	Azamgarh	55.0	5.0	45.4	61.8	59.6	50.0	34.8	19.1	62.0		
Ballia         72.6         3.5         37.2         71.0         67.8         65.9         59.2         52.0         76.9           Balrampur         77.3         8.7         25.1         59.3         56.4         27.6         21.7         46.7         60.0           Banda         63.0         3.2         12.1         69.1         64.1         53.5         36.8         47.9         70.7           Barabanki         52.9         10.3         33.6         45.0         49.8         39.5         21.3         23.9         56.0           Bareilly         76.5         5.1         27.5         61.9         62.8         57.2         41.8         52.1         74.9           Basti         53.9         2.9         31.3         53.7         55.8         50.4         34.0         28.2         63.0           Bijnor         90.7         3.6         52.5         77.5         75.9         62.5         46.9         39.8         71.0           Bulandshahar         45.7         1.9         35.9         82.4         76.1         67.8         50.2         42.7         59.1           Chaidauli         54.4         6.0         28.8 <t< td=""><td>Baghpat</td><td>72.5</td><td>2.6</td><td>39.3</td><td>74.2</td><td>76.2</td><td>76.3</td><td>66.5</td><td>55.8</td><td>74.5</td></t<>	Baghpat	72.5	2.6	39.3	74.2	76.2	76.3	66.5	55.8	74.5		
Balrampur         77.3         8.7         25.1         59.3         56.4         27.6         21.7         46.7         60.0           Banda         63.0         3.2         12.1         69.1         64.1         53.5         36.8         47.9         70.7           Barabanki         52.9         10.3         33.6         45.0         49.8         39.5         21.3         23.9         56.0           Bari         53.9         2.9         31.3         53.7         55.8         50.4         34.0         28.2         63.0           Bijnor         90.7         3.6         52.5         77.5         75.9         62.5         46.9         39.8         71.0           Budantshar         45.7         1.9         35.9         82.4         76.1         67.8         50.2         42.7         59.1           Chitrakot         92.3         5.9         21.9         60.4         60.4         35.0         228.4         16.9         50.1           Chitrakot         92.3         5.9         21.9         60.4         60.4         35.6         22.5         32.7         59.2           Deoria         77.6         3.1         48.0 <th< td=""><td>Bahraich</td><td>43.2</td><td>16.5</td><td>19.4</td><td>47.6</td><td>49.1</td><td>35.4</td><td>17.4</td><td>29.9</td><td>62.6</td></th<>	Bahraich	43.2	16.5	19.4	47.6	49.1	35.4	17.4	29.9	62.6		
Banda         63.0         3.2         12.1         69.1         64.1         53.5         36.8         47.9         70.7           Barabanki         52.9         10.3         33.6         45.0         49.8         39.5         21.3         23.9         56.0           Bareilly         76.5         5.1         27.5         61.9         62.8         57.2         41.8         52.1         74.9           Basti         53.9         2.9         31.3         53.7         55.8         50.4         34.0         28.2         63.0           Bijnor         90.7         3.6         52.5         77.5         75.9         62.5         46.9         39.8         71.0           Buladan*         6.9         27.4         67.6         64.6         46.1         25.2         54.4         82.0           Buladshahar         45.7         1.9         35.9         82.4         76.1         67.8         50.2         42.7         59.1           Chandauli         54.4         6.0         28.8         88.1         53.0         45.3         28.4         16.9         50.1           Chitadauli         55.9         21.9         60.4         60.4	Ballia	72.6	3.5	37.2	71.0	67.8	65.9	59.2	52.0	76.9		
Barabanki         52.9         10.3         33.6         45.0         49.8         39.5         21.3         23.9         56.0           Bareilly         76.5         5.1         27.5         61.9         62.8         57.2         41.8         52.1         74.9           Basti         53.9         2.9         31.3         53.7         55.8         50.4         34.0         28.2         32.0           Bijnor         90.7         3.6         52.5         77.5         75.9         62.5         46.9         39.8         71.0           Bulandrshahar         45.7         1.9         35.9         82.4         76.1         67.8         50.2         42.7         59.1           Chandauli         54.4         6.0         28.8         58.1         53.0         45.3         28.4         16.9         50.1           Chirtakot         92.3         5.9         21.9         60.4         60.4         35.6         23.5         32.7         59.2           Deoria         77.6         3.1         48.0         66.5         63.8         53.7         35.8         27.6         67.2           Etah         67.0         6.3         31.9 <t< td=""><td>Balrampur</td><td>77.3</td><td>8.7</td><td>25.1</td><td>59.3</td><td>56.4</td><td>27.6</td><td>21.7</td><td>46.7</td><td>60.0</td></t<>	Balrampur	77.3	8.7	25.1	59.3	56.4	27.6	21.7	46.7	60.0		
Bareilly         76.5         5.1         27.5         61.9         62.8         57.2         41.8         52.1         74.9           Basti         53.9         2.9         31.3         53.7         55.8         50.4         34.0         28.2         63.0           Bijnor         90.7         3.6         52.5         77.5         75.9         62.5         46.9         39.8         71.0           Budaun*         6.9         27.4         67.6         64.6         46.1         25.2         54.4         82.0           Bulandshahar         45.7         1.9         35.9         82.4         76.1         67.8         50.2         42.7         59.1           Chitrakoot         92.3         5.9         21.9         60.4         60.4         35.6         23.5         32.7         59.2           Deoria         77.6         3.1         48.0         66.5         63.8         53.7         35.8         27.6         67.2           Etah         67.0         6.3         39.9         46.9         45.8         39.2         28.4         32.9         49.9           Etawah         76.9         3.1         28.3         76.5         71.7	Banda	63.0	3.2	12.1	69.1	64.1	53.5	36.8	47.9	70.7		
Basti         53.9         2.9         31.3         53.7         55.8         50.4         34.0         28.2         63.0           Bijnor         90.7         3.6         52.5         77.5         75.9         62.5         46.9         39.8         71.0           Budand*         6.9         27.4         67.6         64.6         46.1         25.2         54.4         82.0           Bulandshahar         45.7         1.9         35.9         82.4         76.1         67.8         50.2         42.7         59.1           Chitakoot         92.3         5.9         21.9         60.4         60.4         35.6         23.5         32.7         59.2           Deoria         77.6         3.1         48.0         66.5         63.8         53.7         35.8         27.6         67.2           Etah         67.0         6.3         39.9         46.9         45.8         39.2         28.4         32.9         49.9           Etawah         76.9         3.1         28.3         76.5         71.7         53.2         33.4         33.9         71.2           Faizabad         86.2         2.9         40.9         61.6         66.1<	Barabanki	52.9	10.3	33.6	45.0	49.8	39.5	21.3	23.9	56.0		
Bijnor         90.7         3.6         52.5         77.5         75.9         62.5         46.9         39.8         71.0           Budaun*         6.9         27.4         67.6         64.6         46.1         25.2         54.4         82.0           Bulandshahar         45.7         1.9         35.9         82.4         76.1         67.8         50.2         42.7         59.1           Chitakoot         92.3         5.9         21.9         60.4         60.4         35.6         23.5         32.7         59.2           Deoria         77.6         3.1         48.0         66.5         63.8         53.7         35.8         27.6         67.2           Etah         67.0         6.3         39.9         46.9         45.8         39.2         28.4         32.9         49.9           Etawah         76.9         3.1         28.3         76.5         71.7         53.2         33.4         33.9         71.2           Faizabad         86.2         2.9         40.9         61.6         66.1         54.5         42.7         32.0         66.5           Farukkhabad         67.0         6.5         32.6         54.5 <td< td=""><td>Bareilly</td><td>76.5</td><td>5.1</td><td>27.5</td><td>61.9</td><td>62.8</td><td>57.2</td><td>41.8</td><td>52.1</td><td>74.9</td></td<>	Bareilly	76.5	5.1	27.5	61.9	62.8	57.2	41.8	52.1	74.9		
Budaun*         6.9         27.4         67.6         64.6         46.1         25.2         54.4         82.0           Bulandshahar         45.7         1.9         35.9         82.4         76.1         67.8         50.2         42.7         59.1           Chandauli         54.4         6.0         28.8         58.1         53.0         45.3         28.4         16.9         50.1           Chitrakoot         92.3         5.9         21.9         60.4         60.4         35.6         23.5         32.7         59.2           Deoria         77.6         3.1         48.0         66.5         63.8         53.7         35.8         27.6         67.2           Etah         67.0         6.3         39.9         46.9         45.8         39.2         28.4         32.9         49.9           Etawah         76.9         3.1         28.3         76.5         71.7         53.2         33.4         33.9         71.2           Faixaha         86.2         2.9         40.9         61.6         66.1         54.5         42.7         32.0         66.5           Farukkhabad         67.0         6.5         32.6         54.5	Basti	53.9	2.9	31.3	53.7	55.8	50.4	34.0	28.2	63.0		
Bulandshahar         45.7         1.9         35.9         82.4         76.1         67.8         50.2         42.7         59.1           Chandauli         54.4         6.0         28.8         58.1         53.0         45.3         28.4         16.9         50.1           Chitrakoot         92.3         5.9         21.9         60.4         60.4         35.6         23.5         32.7         59.2           Deoria         77.6         3.1         48.0         66.5         63.8         53.7         35.8         27.6         67.2           Etah         67.0         6.3         39.9         46.9         45.8         39.2         28.4         32.9         49.9           Etawah         76.9         3.1         28.3         76.5         71.7         53.2         33.4         33.9         71.2           Faizabad         86.2         2.9         40.9         61.6         66.1         54.5         42.7         32.0         66.5           57arukkhabad         67.0         6.5         32.6         54.5         53.7         36.8         27.5         28.1         51.2           Fatehpur         62.1         8.9         29.7	Bijnor	90.7	3.6	52.5	77.5	75.9	62.5	46.9	39.8	71.0		
Chandauli         54.4         6.0         28.8         58.1         53.0         45.3         28.4         16.9         50.1           Chitrakoot         92.3         5.9         21.9         60.4         60.4         35.6         23.5         32.7         59.2           Deoria         77.6         3.1         48.0         66.5         63.8         53.7         35.8         27.6         67.2           Etah         67.0         6.3         39.9         46.9         45.8         39.2         28.4         32.9         49.9           Etawah         76.9         3.1         28.3         76.5         71.7         53.2         33.4         33.9         71.2           Faizabad         86.2         2.9         40.9         61.6         66.1         54.5         42.7         32.0         66.5           Fatukhkabad         67.0         6.5         32.6         54.5         53.7         36.8         27.5         28.1         51.2           Fatukhkabad         67.0         6.5         32.6         54.5         53.7         36.8         27.5         28.1         51.2           Fatebur         62.1         8.9         29.7	Budaun*		6.9	27.4	67.6	64.6	46.1	25.2	54.4	82.0		
Chitrakoot         92.3         5.9         21.9         60.4         60.4         35.6         23.5         32.7         59.2           Deoria         77.6         3.1         48.0         66.5         63.8         53.7         35.8         27.6         67.2           Etah         67.0         6.3         39.9         46.9         45.8         39.2         28.4         32.9         49.9           Etawah         76.9         3.1         28.3         76.5         71.7         53.2         33.4         33.9         71.2           Faizabad         86.2         2.9         40.9         61.6         66.1         54.5         42.7         32.0         66.5           Farukkhabad         67.0         6.5         32.6         54.5         53.7         36.8         27.5         28.1         51.2           Fatehpur         62.1         8.9         29.7         60.2         52.1         51.3         33.6         37.4         57.6           Firozabad         61.0         4.9         39.0         65.3         63.9         50.1         34.7         32.8         55.9           Gutzalbad         43.4         2.6         58.6         <	Bulandshahar	45.7	1.9	35.9	82.4	76.1	67.8	50.2	42.7	59.1		
Deoria         77.6         3.1         48.0         66.5         63.8         53.7         35.8         27.6         67.2           Etah         67.0         6.3         39.9         46.9         45.8         39.2         28.4         32.9         49.9           Etawah         76.9         3.1         28.3         76.5         71.7         53.2         33.4         33.9         71.2           Faizabad         86.2         2.9         40.9         61.6         66.1         54.5         42.7         32.0         66.5           Farukkhabad         67.0         6.5         32.6         54.5         53.7         36.8         27.5         28.1         51.2           Fatehpur         62.1         8.9         29.7         60.2         52.1         51.3         33.6         37.4         57.6           Firozabad         61.0         4.9         39.0         65.3         63.9         50.1         34.7         32.8         55.9           Gautam Buddha Nagar         58.4         4.3         65.6         69.3         71.0         71.9         53.0         35.1         75.6           Ghaziabad         43.4         2.6         58.6	Chandauli	54.4	6.0	28.8		53.0		28.4	16.9			
Etah         67.0         6.3         39.9         46.9         45.8         39.2         28.4         32.9         49.9           Etawah         76.9         3.1         28.3         76.5         71.7         53.2         33.4         33.9         71.2           Faizabad         86.2         2.9         40.9         61.6         66.1         54.5         42.7         32.0         66.5           Farukkhabad         67.0         6.5         32.6         54.5         53.7         36.8         27.5         28.1         51.2           Fatehpur         62.1         8.9         29.7         60.2         52.1         51.3         33.6         37.4         57.6           Firozabad         61.0         4.9         39.0         65.3         63.9         50.1         34.7         32.8         55.9           Gautam Buddha Nagar         58.4         4.3         65.6         69.3         71.0         71.9         53.0         35.1         75.6           Ghaziabad         43.4         2.6         58.6         78.7         83.2         75.5         60.6         50.4         75.4           Ghazipur         91.6         0.3         49.5 <td></td>												
Etawah         76.9         3.1         28.3         76.5         71.7         53.2         33.4         33.9         71.2           Faizabad         86.2         2.9         40.9         61.6         66.1         54.5         42.7         32.0         66.5           Farukkhabad         67.0         6.5         32.6         54.5         53.7         36.8         27.5         28.1         51.2           Fatehpur         62.1         8.9         29.7         60.2         52.1         51.3         33.6         37.4         57.6           Firozabad         61.0         4.9         39.0         65.3         63.9         50.1         34.7         32.8         55.9           Gautam Buddha Nagar         58.4         4.3         65.6         69.3         71.0         71.9         53.0         35.1         75.6           Ghaziabad         43.4         2.6         58.6         78.7         83.2         75.5         60.6         50.4         75.4           Ghazipur         91.6         0.3         49.5         70.0         66.9         70.7         53.7         51.7         85.5           Gorakhpur         67.0         5.9         42.										67.2		
Faizabad         86.2         2.9         40.9         61.6         66.1         54.5         42.7         32.0         66.5           Farukkhabad         67.0         6.5         32.6         54.5         53.7         36.8         27.5         28.1         51.2           Fatehpur         62.1         8.9         29.7         60.2         52.1         51.3         33.6         37.4         57.6           Firozabad         61.0         4.9         39.0         65.3         63.9         50.1         34.7         32.8         55.9           Gautam Buddha Nagar         58.4         4.3         65.6         69.3         71.0         71.9         53.0         35.1         75.6           Ghaziabad         43.4         2.6         58.6         78.7         83.2         75.5         60.6         50.4         75.4           Ghazipur         91.6         0.3         49.5         70.0         66.9         70.7         53.7         51.7         85.5           Gonda         74.4         3.0         32.3         65.7         67.4         61.2         41.6         44.8         60.4           Gorakhpur         67.0         5.9         42.5												
Farukkhabad         67.0         6.5         32.6         54.5         53.7         36.8         27.5         28.1         51.2           Fatehpur         62.1         8.9         29.7         60.2         52.1         51.3         33.6         37.4         57.6           Firozabad         61.0         4.9         39.0         65.3         63.9         50.1         34.7         32.8         55.9           Gautam Buddha Nagar         58.4         4.3         65.6         69.3         71.0         71.9         53.0         35.1         75.6           Ghaziabad         43.4         2.6         58.6         78.7         83.2         75.5         60.6         50.4         75.4           Ghazipur         91.6         0.3         49.5         70.0         66.9         70.7         53.7         51.7         85.5           Gonda         74.4         3.0         32.3         65.7         67.4         61.2         41.6         44.8         60.4           Gorakhpur         67.0         5.9         42.5         60.2         58.7         42.1         22.9         29.8         61.8           Hamirpur         50.6         4.6         30.6												
Fatehpur         62.1         8.9         29.7         60.2         52.1         51.3         33.6         37.4         57.6           Firozabad         61.0         4.9         39.0         65.3         63.9         50.1         34.7         32.8         55.9           Gautam Buddha Nagar         58.4         4.3         65.6         69.3         71.0         71.9         53.0         35.1         75.6           Ghaziabad         43.4         2.6         58.6         78.7         83.2         75.5         60.6         50.4         75.4           Ghazipur         91.6         0.3         49.5         70.0         66.9         70.7         53.7         51.7         85.5           Gonda         74.4         3.0         32.3         65.7         67.4         61.2         41.6         44.8         60.4           Gorakhpur         67.0         5.9         42.5         60.2         58.7         42.1         22.9         29.8         61.8           Hamirpur         50.6         4.6         30.6         67.0         68.1         43.2         36.3         33.6         58.3           Hardoi         51.3         7.7         27.7												
Firozabad         61.0         4.9         39.0         65.3         63.9         50.1         34.7         32.8         55.9           Gautam Buddha Nagar         58.4         4.3         65.6         69.3         71.0         71.9         53.0         35.1         75.6           Ghaziabad         43.4         2.6         58.6         78.7         83.2         75.5         60.6         50.4         75.4           Ghazipur         91.6         0.3         49.5         70.0         66.9         70.7         53.7         51.7         85.5           Gonda         74.4         3.0         32.3         65.7         67.4         61.2         41.6         44.8         60.4           Gorakhpur         67.0         5.9         42.5         60.2         58.7         42.1         22.9         29.8         61.8           Hamirpur         50.6         4.6         30.6         67.0         68.1         43.2         36.3         33.6         58.3           Hardoi         51.3         7.7         27.7         45.1         47.6         35.8         18.6         22.0         58.9           Hathras         48.7         6.5         35.0												
Gautam Buddha Nagar       58.4       4.3       65.6       69.3       71.0       71.9       53.0       35.1       75.6         Ghaziabad       43.4       2.6       58.6       78.7       83.2       75.5       60.6       50.4       75.4         Ghazipur       91.6       0.3       49.5       70.0       66.9       70.7       53.7       51.7       85.5         Gonda       74.4       3.0       32.3       65.7       67.4       61.2       41.6       44.8       60.4         Gorakhpur       67.0       5.9       42.5       60.2       58.7       42.1       22.9       29.8       61.8         Hamirpur       50.6       4.6       30.6       67.0       68.1       43.2       36.3       33.6       58.3         Hardoi       51.3       7.7       27.7       45.1       47.6       35.8       18.6       22.0       58.9         Hathras       48.7       6.5       35.0       55.4       55.2       56.5       40.7       42.4       63.2         Jalaun       97.1       1.8       34.1       67.6       68.4       51.9       41.3       30.4       70.6         Jampur	·											
Ghaziabad       43.4       2.6       58.6       78.7       83.2       75.5       60.6       50.4       75.4         Ghazipur       91.6       0.3       49.5       70.0       66.9       70.7       53.7       51.7       85.5         Gonda       74.4       3.0       32.3       65.7       67.4       61.2       41.6       44.8       60.4         Gorakhpur       67.0       5.9       42.5       60.2       58.7       42.1       22.9       29.8       61.8         Hamirpur       50.6       4.6       30.6       67.0       68.1       43.2       36.3       33.6       58.3         Hardoi       51.3       7.7       27.7       45.1       47.6       35.8       18.6       22.0       58.9         Hathras       48.7       6.5       35.0       55.4       55.2       56.5       40.7       42.4       63.2         Jalaun       97.1       1.8       34.1       67.6       68.4       51.9       41.3       30.4       70.6         Jaunpur       70.8       2.1       38.1       71.0       65.1       52.9       41.0       42.6       66.0         JyotibaPhuleNagar												
Ghazipur       91.6       0.3       49.5       70.0       66.9       70.7       53.7       51.7       85.5         Gonda       74.4       3.0       32.3       65.7       67.4       61.2       41.6       44.8       60.4         Gorakhpur       67.0       5.9       42.5       60.2       58.7       42.1       22.9       29.8       61.8         Hamirpur       50.6       4.6       30.6       67.0       68.1       43.2       36.3       33.6       58.3         Hardoi       51.3       7.7       27.7       45.1       47.6       35.8       18.6       22.0       58.9         Hathras       48.7       6.5       35.0       55.4       55.2       56.5       40.7       42.4       63.2         Jalaun       97.1       1.8       34.1       67.6       68.4       51.9       41.3       30.4       70.6         Jaunpur       70.8       2.1       38.1       71.0       65.1       52.9       41.0       42.6       66.0         JyotibaPhuleNagar       63.4       4.7       51.1       71.3       70.6       68.3       48.9       36.2       65.4         Kannauj												
Gonda       74.4       3.0       32.3       65.7       67.4       61.2       41.6       44.8       60.4         Gorakhpur       67.0       5.9       42.5       60.2       58.7       42.1       22.9       29.8       61.8         Hamirpur       50.6       4.6       30.6       67.0       68.1       43.2       36.3       33.6       58.3         Hardoi       51.3       7.7       27.7       45.1       47.6       35.8       18.6       22.0       58.9         Hathras       48.7       6.5       35.0       55.4       55.2       56.5       40.7       42.4       63.2         Jalaun       97.1       1.8       34.1       67.6       68.4       51.9       41.3       30.4       70.6         Jaunpur       70.8       2.1       38.1       71.0       65.1       52.9       41.0       42.6       66.0         JyotibaPhuleNagar       63.4       4.7       51.1       71.3       70.6       68.3       48.9       36.2       65.4         Kannauj       80.0       3.6       34.3       66.6       62.3       44.6       34.7       41.3       55.4												
Gorakhpur       67.0       5.9       42.5       60.2       58.7       42.1       22.9       29.8       61.8         Hamirpur       50.6       4.6       30.6       67.0       68.1       43.2       36.3       33.6       58.3         Hardoi       51.3       7.7       27.7       45.1       47.6       35.8       18.6       22.0       58.9         Hathras       48.7       6.5       35.0       55.4       55.2       56.5       40.7       42.4       63.2         Jalaun       97.1       1.8       34.1       67.6       68.4       51.9       41.3       30.4       70.6         Jaunpur       70.8       2.1       38.1       71.0       65.1       52.9       41.0       42.6       66.0         Jhansi       66.7       2.9       20.0       68.8       66.0       60.5       48.5       52.2       67.6         JyotibaPhuleNagar       63.4       4.7       51.1       71.3       70.6       68.3       48.9       36.2       65.4         Kannauj       80.0       3.6       34.3       66.6       62.3       44.6       34.7       41.3       55.4												
Hamirpur 50.6 4.6 30.6 67.0 68.1 43.2 36.3 33.6 58.3 Hardoi 51.3 7.7 27.7 45.1 47.6 35.8 18.6 22.0 58.9 Hathras 48.7 6.5 35.0 55.4 55.2 56.5 40.7 42.4 63.2 Jalaun 97.1 1.8 34.1 67.6 68.4 51.9 41.3 30.4 70.6 Jaunpur 70.8 2.1 38.1 71.0 65.1 52.9 41.0 42.6 66.0 Jhansi 66.7 2.9 20.0 68.8 66.0 60.5 48.5 52.2 67.6 JyotibaPhuleNagar 63.4 4.7 51.1 71.3 70.6 68.3 48.9 36.2 65.4 Kannauj 80.0 3.6 34.3 66.6 62.3 44.6 34.7 41.3 55.4												
Hardoi       51.3       7.7       27.7       45.1       47.6       35.8       18.6       22.0       58.9         Hathras       48.7       6.5       35.0       55.4       55.2       56.5       40.7       42.4       63.2         Jalaun       97.1       1.8       34.1       67.6       68.4       51.9       41.3       30.4       70.6         Jaunpur       70.8       2.1       38.1       71.0       65.1       52.9       41.0       42.6       66.0         Jhansi       66.7       2.9       20.0       68.8       66.0       60.5       48.5       52.2       67.6         JyotibaPhuleNagar       63.4       4.7       51.1       71.3       70.6       68.3       48.9       36.2       65.4         Kannauj       80.0       3.6       34.3       66.6       62.3       44.6       34.7       41.3       55.4	<u> </u>											
Hathras       48.7       6.5       35.0       55.4       55.2       56.5       40.7       42.4       63.2         Jalaun       97.1       1.8       34.1       67.6       68.4       51.9       41.3       30.4       70.6         Jaunpur       70.8       2.1       38.1       71.0       65.1       52.9       41.0       42.6       66.0         Jhansi       66.7       2.9       20.0       68.8       66.0       60.5       48.5       52.2       67.6         JyotibaPhuleNagar       63.4       4.7       51.1       71.3       70.6       68.3       48.9       36.2       65.4         Kannauj       80.0       3.6       34.3       66.6       62.3       44.6       34.7       41.3       55.4	•											
Jalaun     97.1     1.8     34.1     67.6     68.4     51.9     41.3     30.4     70.6       Jaunpur     70.8     2.1     38.1     71.0     65.1     52.9     41.0     42.6     66.0       Jhansi     66.7     2.9     20.0     68.8     66.0     60.5     48.5     52.2     67.6       JyotibaPhuleNagar     63.4     4.7     51.1     71.3     70.6     68.3     48.9     36.2     65.4       Kannauj     80.0     3.6     34.3     66.6     62.3     44.6     34.7     41.3     55.4												
Jaunpur     70.8     2.1     38.1     71.0     65.1     52.9     41.0     42.6     66.0       Jhansi     66.7     2.9     20.0     68.8     66.0     60.5     48.5     52.2     67.6       JyotibaPhuleNagar     63.4     4.7     51.1     71.3     70.6     68.3     48.9     36.2     65.4       Kannauj     80.0     3.6     34.3     66.6     62.3     44.6     34.7     41.3     55.4												
Jhansi     66.7     2.9     20.0     68.8     66.0     60.5     48.5     52.2     67.6       JyotibaPhuleNagar     63.4     4.7     51.1     71.3     70.6     68.3     48.9     36.2     65.4       Kannauj     80.0     3.6     34.3     66.6     62.3     44.6     34.7     41.3     55.4												
JyotibaPhuleNagar     63.4     4.7     51.1     71.3     70.6     68.3     48.9     36.2     65.4       Kannauj     80.0     3.6     34.3     66.6     62.3     44.6     34.7     41.3     55.4	•											
Kannauj 80.0 3.6 34.3 66.6 62.3 44.6 34.7 41.3 55.4												
NORTH THE TAX STATE OF THE STAT	KanpurDehat	94.0	5.6	37.3	52.6	52.2	39.9	28.7	18.8	57.4		



# **UTTAR PRADESH RURAL**

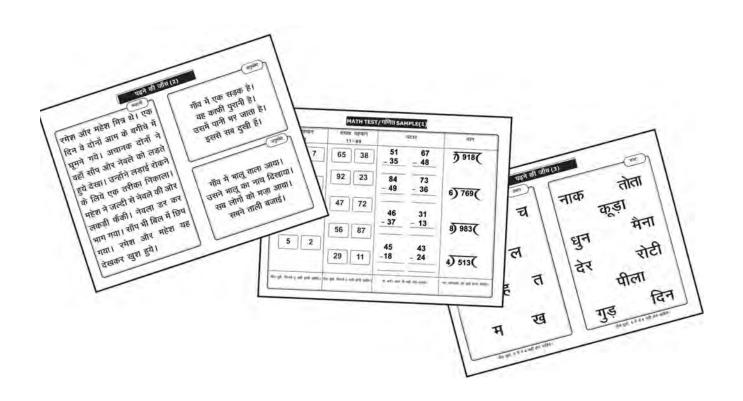
	Anganwadi or Balwadi		PRIVATE SCHOOL	STD 1-2 : LEAF	RNING LEVELS		STD 3-5 : LEAR	NING LEVELS	
District	% Children (Age 3-4) in Anganwadi or pre-school		% Children (Age: 6-14) in Private school	% Children (Std 1-2) who CAN READ letters, words or more	% Children (Std 1-2) who CAN RECOGNIZE NUMBERS (1-9) or more	% Children (Std 3-5) who CAN READ Level 1 (Std 1 Text) or more	% Children (Std 3-5) who CAN DO SUBTRACTION or more	% Children (Std 3-5) who CAN TELL TIME of both clocks	% Children (Std 3-5) who CAN DO CURRENCY TASKS
Kaushambi	36.9	6.9	39.0	65.2	58.5	56.1	40.0	41.8	55.1
Lakhimpur Kheri	54.7	13.5	30.6	53.4	54.1	37.0	22.8	18.2	64.0
Kushinagar	51.2	4.3	42.6	76.1	67.6	62.5	52.3	52.9	73.2
Lalitpur	45.5	3.9	16.3	45.4	38.7	28.4	22.2	37.7	61.9
Lucknow	81.8	9.1	40.4	62.0	64.2	44.7	23.5	26.1	70.8
Mahoba	41.7	4.8	17.5	74.1	72.0	53.2	34.2	52.2	73.5
Maharajganj	68.9	6.7	36.7	59.2	53.7	47.4	29.3	28.0	53.9
Mainpuri	54.6	6.7	38.4	55.9	55.2	37.6	24.7	24.7	50.0
Mathura	41.6	3.2	57.5	67.2	63.3	59.0	43.8	42.7	64.0
Mau	28.9	1.0	29.5	70.2	69.0	56.4	38.2	33.0	77.6
Meerut	83.9	5.4	52.3	73.2	73.7	69.3	45.1	45.2	70.5
Mirzapur	82.2	2.5	23.3	50.0	49.9	47.0	27.8	27.5	51.0
Moradabad	69.4	7.5	44.3	66.1	68.9	55.3	37.7	50.6	78.0
Muzaffarnagar	53.6	7.0	38.9	79.1	79.1	77.2	70.0	65.2	85.3
Pilibhit	67.4	7.6	27.1	54.7	54.7	38.6	31.1	39.1	60.2
Pratapgarh	58.1	2.4	46.4	74.6	70.8	53.4	36.0	33.9	69.8
Rae Bareli	70.3	7.7	31.7	60.4	58.3	39.2	21.1	18.3	61.9
Rampur	70.1	9.7	25.9	73.5	72.6	46.6	22.0	54.6	64.9
Saharanpur	72.1	5.4	46.7	72.0	75.8	67.2	44.5	42.9	70.3
Sant Kabir Nagar	33.0	12.3	33.3	53.7	51.8	48.3	27.9	39.7	68.3
Sant Ravidas NagarBh	53.6	2.4	42.8	60.0	58.2	56.0	44.1	46.5	63.6
Shahjahanpur	51.2	12.9	22.2	53.7	55.7	27.1	16.4	25.4	47.0
Shravasti	43.3	8.5	12.9	44.0	41.8	27.0	18.1	31.0	64.8
Siddharth Nagar	35.9	8.5	18.3	54.6	50.9	39.5	26.2	30.6	63.7
Sitapur	65.8	10.2	24.8	48.2	49.0	30.8	16.5	14.5	56.4
Sonbhadra	45.4	6.5	21.7	65.9	61.9	54.3	28.3	32.1	55.6
Sultanpur	49.7	3.3	46.0	48.7	56.4	42.6	24.7	24.7	67.3
Unnao	65.7	5.6	37.3	61.4	62.6	47.6	36.3	37.6	65.1
Varanasi	51.7	4.0	33.6	73.1	70.0	57.8	37.4	31.4	67.8
Total	62.4	5.6	35.9	62.1	61.1	50.7	35.2	36.5	64.9

<sup>\*</sup> Blank cells indicate insufficient data.



### UTTARAKHAND RURAL

	Anganwadi or Balwadi		PRIVATE SCHOOL	STD 1-2 : LEAF	Std 1-2: Learning levels Std 3-5: Learning levels				
District	% Children (Age 3-4) in Anganwadi or pre-school		% Children (Age: 6-14) in Private school	% Children (Std 1-2) who CAN READ letters, words or more	% Children (Std 1-2) who CAN RECOGNIZE NUMBERS (1-9) or more	% Children (Std 3-5) who CAN READ Level 1 (Std 1 Text) or more	% Children (Std 3-5) who CAN DO SUBTRACTION or more	% Children (Std 3-5) who CAN TELL TIME of both clocks	% Children (Std 3-5) who CAN DO CURRENCY TASKS
Bageshwar	98.6	0.6	15.4	84.4	83.8	80.0	58.2	52.3	73.9
Chamoli	58.6	0.3	13.1	82.4	79.6	79.1	61.2	48.7	69.7
Champawat	98.5	1.0	21.9	89.9	89.5	82.4	68.0	65.1	93.3
Dehradun	94.3	1.2	43.3	76.8	79.3	68.2	54.1	32.3	72.0
Haridwar	90.8	0.8	39.9	75.0	75.2	68.3	56.1	57.6	81.4
Nainital	73.9	2.3	20.2	76.0	76.4	76.1	57.3	54.4	75.6
Pithoragarh	91.1	0.3	21.6	79.4	74.4	80.5	61.1	53.2	73.6
Rudraprayag	95.3	0.2	19.0	77.2	75.8	76.7	61.6	53.9	69.9
Tehri Garhwal*		0.6	22.5	80.5	78.6	76.3	55.6	32.1	69.7
Total	89.8	1.0	27.9	79.8	79.4	75.2	59.8	48.7	73.2



<sup>\*</sup> Blank cells indicate insufficient data.



### WEST BENGAL RURAL

	Anganwadi or Balwadi		PRIVATE SCHOOL	STD 1-2 : LEAR	RNING LEVELS	Std 3-5 : Learning levels			
District	% Children (Age 3-4) in Anganwadi or pre-school		% Children (Age: 6-14) in Private school	% Children (Std 1-2) who CAN READ letters, words or more	% Children (Std 1-2) who CAN RECOGNIZE NUMBERS (1-9) or more	% Children (Std 3-5) who CAN READ Level 1 (Std 1 Text) or more	% Children (Std 3-5) who CAN DO SUBTRACTION or more	% Children (Std 3-5) who CAN TELL TIME of both clocks	% Children (Std 3-5) who CAN DO CURRENCY TASKS
Bankura	68.0	7.3	1.6	79.9	77.6	64.0	53.1	32.9	74.7
Barddhaman	80.6	3.6	1.3	93.1	92.6	80.9	69.7	43.6	72.6
Birbhum	72.5	9.7	1.4	73.7	73.1	58.4	44.3	33.5	64.7
Dakshin Dinajpur	87.5	3.6	5.7	82.5	84.1	65.4	60.5	43.2	68.8
Darjeeling	72.6	2.2	29.1	95.0	97.2	73.3	64.3	58.1	87.2
Howrah	86.3	5.4	2.9	87.2	88.0	77.8	60.1	42.6	81.8
Hoogli	84.3	4.1	2.4	91.1	93.8	68.8	56.0	36.2	72.5
Jalpaiguri	62.8	3.4	6.8	77.5	84.1	59.9	48.6	31.0	81.8
Cooch Behar	59.8	1.5	6.5	88.6	88.1	67.0	52.2	33.5	70.3
Maldah	73.2	7.4	16.0	76.6	76.6	60.3	49.0	40.1	75.7
Medinipur	79.5	5.5	4.6	86.2	87.1	82.6	75.1	42.6	74.2
Murshidabad	79.3	4.3	2.9	85.2	87.4	58.5	47.8	40.1	64.4
Nadia	90.1	7.7	2.3	88.2	87.6	62.6	48.0	33.0	68.8
North 24 -Parganas	82.6	2.2	4.4	91.4	93.8	68.6	52.3	33.7	81.4
Puruliya	61.2	11.8	8.8	73.0	73.7	53.6	54.5	35.7	70.3
South 24-Parganas	73.0	7.4	5.7	91.0	89.4	75.9	55.9	29.1	85.5
Uttar Dinajpur	63.4	9.5	4.2	66.3	68.1	51.1	33.1	23.1	72.2
Total	75.9	5.7	5.3	84.0	84.8	67.7	55.5	36.9	74.0

